

REPORT

18 – 24 ROBERTSONS ROAD TAYLORS LAKES Phase 1 Environmental Site Assessment

Prepared For

Department of Treasury and Finance



18 – 24 Roberstons Rd, Taylors Lakes – Phase 1 Environmental Site Assessment

Rev.	Document	Project		Approved for issue						
no.	purpose	Engineer(s) / Scientist(s)	Reviewer	Approved by	Signature	Date				
А	Draft	Thomasin Bales	Kathryn Proctor	Paul Fridell	Paul Jotel	September 2010				
00	Final report	Kathryn Proctor	Kathryn Proctor	Paul Fridell	Paul Jotel	September 2010				

Copyright

© Meinhardt Infrastructure & Environment Pty Ltd 2010

This document is subject to copyright. Use or copying of this document in whole or part without the written permission of Meinhardt Infrastructure & Environment Pty Ltd constitutes an infringement of copyright.

DisclaimerInformation in this document is current as of September 2010. While all professional care has been undertaken in preparing the document, Meinhardt accepts no liability for loss or damages incurred as a result of reliance placed upon its content. The mention of any company, product or process in this report does not constitute or imply endorsement by Meinhardt.

TABLE OF CONTENTS

1.	Introduction	
	1.2. Scope of Works	
2.	Site Description	
3.	Site History	5 5 5
4.	Geology and Hydrogeology	7
5.	Potential for Contamination	es8
6.	Conclusions and Recommendations	9
7.	References	10
List of Table 2- Table 2- Table 2- Table 3- Table 3- Table 5-	Potentially contaminating infrastructure / ma EPA database sites potentially within 2km of Priority Sites within 2km of the site	of the site

Appendices

Appendix A. FIGURES

Appendix B. CURRENT AND HISTORICAL CERTIFICATES OF TITLE

Appendix C. ZONING DATA

Appendix D. SITE PHOTOGRAPHS

Appendix E. EPA DATABASE SEARCH RESULTS

Appendix F. KEILOR HISTORICAL SOCIETY SEARCH

Appendix G. HISTORICAL AERIAL PHOTOGRAPHS

Appendix H. DEWHA DATABASE SEARCH RESULTS

Appendix I. GROUNDWATER DATABASE SEARCH RESULTS

1. Introduction

Meinhardt Infrastructure & Environment Pty Ltd (Meinhardt) has been engaged by Victoria's Department of Treasury & Finance (DTF), on behalf of Victoria's Department of Education & Early Childhood Development (DEECD), to undertake a Phase 1 Environmental Site Assessment (ESA) of a former proposed school site in Taylors Lakes (the site). The site is located at 18 – 24 Robertsons Road, Taylors Lakes, Victoria, and is currently zoned 'Public Use'. It is understood that DEECD intend to have the site rezoned for 'Residential 1' use.

1.1. Objective

The objective of Meinhardt's Phase 1 ESA is to assess the existing environmental condition of the site in relation to the potential for contamination of soil and/or groundwater.

1.2. Scope of Works

The following works were undertaken as part of the site investigation:

- Review of the site's history to determine potential areas of contamination;
- Review of available geological and hydrogeological maps and databases;
- Completion of a site walkover to identify any potentially contaminating infrastructure; and
- Completion of a report detailing the findings.

2. Site Description

2.1. Titles, Zoning and Overlays

Meinhardt sourced current titles for the site from A'Beckett Law Searching Service. The site comprises Reserve 1 on Plan of Subdivision 316588A, Volume 10133 Folio 468. The total area under investigation is $91,338 \, \text{m}^2$. The site's certificates of title, including historical titles, are provided in Appendix B.

A review of DSE's *Planning Schemes and Maps Online* (DSE 2010a) indicates that the site is zoned entirely as a Public Use Zone to be utilised for Education (PUZ2). Overlay maps accessed from the referring website (DSE 2010b) show that no overlays apply to the site. Zoning data pertaining to the site is provided in Appendix C.

2.2. Site Setting

The site is located on the southeast side of Robertsons Rd, Taylors Lake, roughly between McCubbin Drive and Landsbourgh Avenue (Figure 1, Appendix A). Land uses surrounding the site are detailed in Table 2-1 below.

Table 2-1 Surrounding land uses

Direction	Surrounding land use
Northeast	Bounded by established residences, beyond which lie Landsbourgh Avenue and more established residences.
Southeast	Bounded by established residences and a small length of Tasman Crescent.
Southwest	Bounded by vacant land, also zoned PUZ2, beyond which lie McCubbin Drive and established residences.
Northwest	Bounded by Robertsons Road, beyond which lies the Taylors Lakes Campus of Overnewton Anglican Community College (grade prep – year nine).

2.3. Topography and Hydrology

The site undulates very gently, sloping out from the centre of the site. No obvious signs of fill were seen on the site, and an absence of fill is supported by the presence of visible surficial basalt floaters across the site.

Some of the site's surface water would drain into the municipal stormwater system after draining offsite to adjacent street gutters. Surface water collected from the southeast corner of the site, however, would enter the system by draining along the site's southeast boundary depression, and into the site's southeast corner stormwater pit.

2.4. Site Use

Meinhardt staff visited the site on 25th August 2010. The site was essentially found to be empty of any established infrastructure. However, there was sign of a disused racing track across most of the site, and a line of established windbreak trees was present along part of the southwestern boundary of the site.

Potentially contaminating materials that were observed on site by Meinhardt staff are noted in Table 2-2 below. Photographs of the infrastructure / materials in question are provided in Appendix D.

Table 2-2 Potentially contaminating infrastructure / materials on site

Location on site	Potentially contaminating infrastructure / materials
Two discrete locations in the northwest of the site	Dumped material – possibly only cement sheeting, possibly asbestos

Additionally, it should be noted that the site is currently being used to dump unwanted material not specifically noted in Table 2-2 above. This includes building waste such as empty paint tins, bricks, concrete and concrete sheeting; households items such as a mattress, chairs, rugs, car parts as well as other general paper and plastic rubbish. Such material has not been mentioned because most of that currently present doesn't contaminate its surrounds. However, this behaviour should be noted, as the ongoing dumping of material presents an ongoing hazard that contaminating material may be dumped.

2.5. EPA Databases

The Environmental Protection Authority Victoria (EPA) provides online listings of all sites which have been issued with a Certificate or Statement of Environmental Audit, or are currently the subject of a Clean Up Notice or a Pollution Abatement Notice. Sites are listed by municipality and locality, and those municipality / locality combinations which lie at least partially within a two kilometre radius of the site are listed in Table 2-3 below.

Table 2-3 EPA database sites potentially within 2km of the site

Municipality	Locality	# Environmental Aduits	# Priority Sites		
Brimbank	Calder Park	-	-		
Brimbank	Hillside	-	-		
Brimbank	Keilor Park	-	-		
Brimbank	Keilor North	-	-		
Brimbank	Taylors Lakes	-	-		
Hume	Bulla	2	1		
Hume	Bulla	3	-		
Melton	Hillside	-	-		

A review of EPA's List of Issued Certificates and Statements of Environmental Audit (EPA 2010a) found that no Environmental Audits have been carried out within the municipality / locality combinations listed in Table 2.3 above. A review of EPA's Priority Sites Register

(EPA 2010b) found two Priority Sites within the municipality / locality combinations listed in Table 2.3 above, and that of these, one lies within 2km of the site. Details regarding this Priority Site are provided In Table 2-4 below.

Table 2-4 Priority Sites within 2km of the site

Priority Site	Reason for listing	Address	Issued	Position relative to site
Former Sydenham Quarry	Clean Up Notice Issued	Sydenham Road Sydenham	5 th April 2005	~1km south

The Clean Up Notice was issued because the former Sydenham Quarry, which had been used for disposal of petroleum and other wastes between 1948 and 1972 (Brimbank City Council 2006), has been found to have pollution of soil and of groundwater on the premises. However, given that the Priority Site is located on the far side of Taylors Creek, it is considered unlikely that any former or current contamination issues at the former Sydenham Quarry would have any bearing on the subject site of this report.

Copies of relevant municipality / locality pages within the currently available EPA listings are provided in Appendix E.

2.6. Storage Systems

Upon request Energy Safe Victoria (ESV) carried out a search of the Cathodic Protection Systems Database but did not identify any registered cathodic protection systems at the site. Additionally, WorkSafe Victoria (WSV) was contacted but no dangerous goods information relevant to the site was identified. The received search results are located in Appendix J.

roject No | 105xxx www.meinhardtgroup.com

3. Site History

3.1. Anecdotal Evidence

The Keilor Historical Society conducted a historical search for the site area (see Appendix F for historical search report). The historical search identified that the site was part of a farm owned by the Welsh family in the 20th century. Neville Welsh trained horses for harness racing, with part of the site containing his training track. The area remained rural until around the 1970's, when residential development began on the south side of the Keilor-Melton Road.

3.2. Historical Titles

An historical title search was conducted to establish previous owners of the site. A summary of the search results is presented in Table 3-1 below, and copies of historical certificates of title are provided in Appendix B.

Table 3-1 Site ownership, as indicated by historical certificates of title

Date	Site and surrounding land description
1912	John Bakewell McArthur (Licensed Victualler)
1943	Arthur Gunter, Harold Elliott Gunter and William Arthur Gunter (Jewellers)
1971	Lewis Leslie Welsh (Farmer and Grazier)
1990	Ballow Nominees Pty Ltd
1993	The Minister of the Crown for the Time Being Administering the Education Act 1958

3.3. Historical Aerial Photographs

Historical aerial photographs dating from 1945 - 1991 were obtained for the site. Brief descriptions of the photographs are provided in Table 3-2 below, and copies are provided in Appendix G.

Table 3-2 Site description from historical aerial photographs

Date	Description
1945	The site is vacant land. The land on the south eastern boundary has some buildings bordering the site. The sports oval is visible south east of the site. Grazing appears to be the main surrounding land use. Sydenham train station and train line is visible south of the site.
1968	There is a racing track located on the site area and there are wind break trees visible on the south eastern boundary. The surrounding main land use remains as farming.
1974	The race track remains on-site, though there are now buildings located on the north western boundary. The grass surrounding the track appears to have been cleared. The surrounding land uses remain as farming, with an increase in residential development south west of the site.
1986	The site appears to remain the same, with race track, trees and buildings still located on the site. Further residential development is visible south east and south west of the site.
1991	Both the racing track and the line of windbreak trees along the southwestern boundary of the site are clearly visible. No other infrastructure is visible onsite. Land immediately surrounding the site, extending out to the north and northwest, still generally consists of cleared vacant land, and is possibly still being used for grazing. This is typical of the Newer Volcanics plains at the time. There is no evidence of any cattle dips.
	Sydenham is present to the west and southwest of the site, both as established and developing residential land. Developing residential land in Taylors Lakes is also present to the east and southeast of the site. Calder Park Motorsport Complex is visible to the northwest of the site, and Keilor Public Golf Course is visible to the northeast.

3.4. Australian Heritage Places Inventory

A review of DEWHA's *Australian Heritage Places Inventory* (DEWHA 2010) indicates no heritage places / areas on or in the immediate vicinity of the site. The database was searched for the suburb "Taylors Lake" and the Local Government Area "Brimbank". Results are provided in Appendix H.

4. Geology and Hydrogeology

4.1. Geology

A review of the *Melbourne Geological Map Sheet* (Geological Survey of Victoria 1997) indicates that the site is located on Quaternary Newer Volcanics, described on the map as consisting of tholeiitic to alkaline basalts, minor scoria and ash. This is supported by field identification of visible surficial basalt floaters across the site.

4.2. Potential Acid Sulphate Soils

A review of the *Melbourne Coastal Acid Sulfate Soil Hazard Map Sheet* (DPI 2002) indicates that the site is not in the vicinity of a probable acid sulfate soils (PASS) area. However, it should be noted that the map sheet specifically covers coastal, but not inland, acid sulfate soil hazard.

4.3. Hydrogeology

A review of the South Western Victoria Water Table Aquifers Groundwater Beneficial Use Map Sheet (DCNR 1995) shows that the site is located on the Newer Volcanics aquifer system. This system is comprised of a number of basalt flows that are often separated by clay and silt aquitards. The groundwater occurs in fractures, joints, vesicular openings and in contact zones between flows. The amount of groundwater that can be held in storage or transmitted through the basalt depends on the size of individual openings, their density, continuity and degree of interconnection (Leonard 1992).

The South Western Victoria Water Table Aquifers Groundwater Beneficial Use Map Sheet (DCNR 1995) also indicates that the regional water table aquifer has a 'Segment C' groundwater salinity, corresponding to a total dissolved solids (TDS) concentration range of 3,501 – 13,000 milligrams per litre (mg/L).

A search of DSE's *Victorian Water Resources Data Warehouse* (DSE 2010c) established that there are twelve registered groundwater bores within a 2km radius of the site. However, this source provided no additional information pertaining to local groundwater quality, such as might have been obtained from the registered use of these bores or from any groundwater parameter measurements. Results of the groundwater database search, including a map illustrating the location of wells relative to the site, are included in Appendix I.

5. Potential for Contamination

5.1. Potential on Site Contamination Sources

The site, prior to being used as a harness racing track is likely to have been used as grazing farmland. These uses are considered to pose a negligible risk to the surrounding environment.

The potentially contaminating infrastructure / materials observed on site during the site visit (already detailed in Table 2-2) constitute further sources of possible contamination. A summary of potential contamination issues is presented in Table 5-1 below.

Table 5-1 Summary of potential on site contamination

Area	Potential source	Potential contaminants
Two discrete locations in the northwest of the site	Dumped material (cement sheeting)	Possible asbestos

It is acknowledged that herbicides (containing arsenic) and pesticides (containing Organo Chlorine Pesticides (OCPs), Organo Phosphorous Pesticides (OPPs) and arsenic) may have been used on the site in localised areas for weed or pest control, however these are not considered significant contaminant sources as the chemicals were unlikely to have been stored on-site (no evidence of storage facilities), no cattle dip infrastructure was identified on-site, and no evidence of intensive cropping or agriculture was identified which may have necessitated a higher intensive use on a broad acre scale.

5.2. Potential Off Site Contamination Sources

Surrounding land is currently generally residential in nature, with the exceptions of the school to the northwest and the commercial area to the southeast. Historically, surrounding land seems to have been used firstly for farmland and then for increasingly urbanised residential areas. Meinhardt considers such uses to pose minimal risk of off site source contamination to the site.

However, a Woolworths Caltex service station was noted adjacent to the Watergardens Shopping Centre, approximately 500 metres to the south of the site. Groundwater in the vicinity of the service station is considered likely to flow in a generally southerly direction, towards the adjacent Taylors Creek. It is therefore considered unlikely that the service station poses a significant off site source of contamination.

6. Conclusions and Recommendations

Meinhardt conclude that, based on the information made available during this assessment:

- The site is likely to have been utilised for grazing farmland, and as a harness racetrack:
- The topography of the site undulates very gently, and the site's surface water would flow into the local municipal stormwater system through an onsite pit and adjacent street gutters;
- Surficial geology in the vicinity of the site is considered to comprise Quaternary Newer Volcanics, consisting of basalt and possibly minor scoria and ash;
- Groundwater in the vicinity of the site has been mapped with a moderately high salinity (3,501 13,000 mg/L TDS), which can support beneficial uses for stock, industry, ecosystem protection, and buildings and structures;
- There is an undefined risk of contamination from dumped material that may include asbestos;
- There is an ongoing risk that contaminating material may be dumped given current behaviour; and
- There is a negligible risk of contamination from off site sources; and
- Considering there has been no development on the site, there potentially may be Volcanic Plains Grasslands located on the site, which is considered critically endangered under the federal Environment Protection and Biodiversity Conservation (EPBC) Act.

In consideration of these conclusions, it is recommended that:

- In the event that the dumped waste material is removed from the site, if soil removal is required, the waste material should be sampled and classified in accordance with EPA guidelines (Publication 441); and
- A flora and fauna assessment should be conducted prior to site development.

7. References

Brimbank City Council, 2006. New Car Park at Watergardens Railway Station. Accessed at http://www.brimbank.vic.gov.au/page/page.asp?page_ld=1506, accessed 13th September 2010.

DCNR (Department of Conservation and Natural Resources), 1995. Victorian Groundwater Beneficial Use Map Series: South Western Victoria Water Table Aquifers.

DEWHA (Department of the Environment, Water, Heritage and the Arts, Commonwealth of Australia), 2010. Australian Heritage Places Inventory. Accessed at http://www.heritage.gov.au/ahpi/index.html, accessed 4th September 2010.

DPI (Department of Primary Industries, Victoria), 2002. 1:100,000 Coastal Acid Sulfate Soil Hazard Map Series: Melbourne T7822. Published by DNRE (Department of Natural Resources and Environment, Victoria).

DSE (Department of Sustainability and Environment), 2010a. *Planning Schemes and Maps Online*. Accessed at http://.www.dse.vic.gov.au/planningschemes/brimbank/maps/brimbank01zn.pdf, accessed 3rd September 2010, current at 7th December 2007.

DSE, 2010b. *Planning Schemes and Maps Online*. Accessed at http://www.dse.vic.gov.au/planningschemes/brimbank/map.html, accessed 3rd September 2010.

DSE, 2010c. *Victorian Water Resources Data Warehouse*. Accessed at http://www.vicwaterdata.net/vicwaterdata/home.aspx, accessed 17th August 2010.

EPA (Environment Protection Authority Victoria), 2010a. *List of Issued Certificates and Statements of Environmental Audit.* Accessed at http://www.epa.vic.gov.au/envaudit/docs/Listof53XAudits.pdf, accessed 5th September 2010, current at 2nd August 2010.

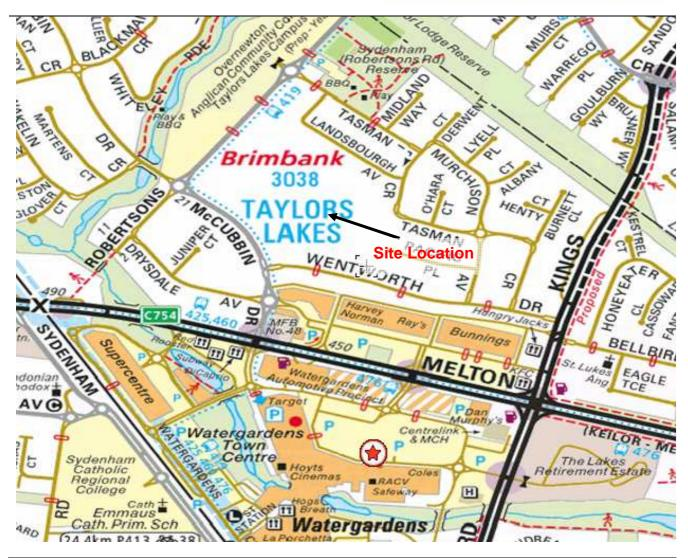
EPA, 2010b. *Priority Sites Register*. Accessed at http://www.epa.vic.gov.au/land/docs/PSR-Jul-10.pdf, accessed 5th September 2010, current at 30th July 2010.

Geological Survey of Victoria, 1997. 1:250,000 Geological Map Series: Melbourne SJ 55-5. Edition 2, published by DNRE (Department of Natural Resources and Environment, Victoria).

Leonard, J., 1992. Drought Management Plan for Victoria's Water Resources: An Overview of Victoria's Groundwater Resources. Published by DWR (Department of Water Resources, Victoria).





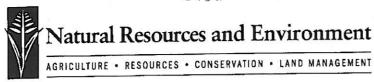


Source: www.stree-directory.com.au

18 - 24 Robertsons Road, Taylors Lakes - Phase I Environmental Site Assessment

105722-00-A Figure 1: Site Location Revision A







F10133-468-1-6

REGISTER SEARCH STATEMENT Land Titles Office, Victoria

Page

Enquiry no : 1

Security no : 123430925784J

Customer code:

Volume 10133 Folio 468 Printed 09/12/2001 05:06 pm

LAND

RESERVE 1 on Plan of Subdivision 316588A. PARENT TITLE Volume 08870 Folio 291 Created by instrument S522807A 07/06/1993

REGISTERED PROPRIETOR -----

ESTATE FEE SIMPLE

SOLE PROPRIETOR

THE MINISTER OF THE CROWN FOR THE TIME BEING ADMINISTERING THE EDUCATION ACT 1958 S522807A 07/06/1993

ENCUMBRANCES, CAVEATS AND NOTICES _____

> Any encumbrances created by Section 98 Transfer of Land Act 1958 or Section 24 Subdivision Act 1988 and any other encumbrances shown or entered on the plan set out under DIAGRAM LOCATION below.

DIAGRAM LOCATION _____

SEE PS316588A FOR FURTHER DETAILS AND BOUNDARIES

UNREGISTERED DEALINGS ______

Obtain Final Search Statement for unregistered dealings

STATEMENT END

A'BECKETT LAW SEARCHING SERVICE

LAND VICTORIA

283 Queen Street, Melbourne 3000 DX 250639 10133/468, Page 1 of 1, Printed 10:12 19/08/2010, Search Enquiry 0805899, Customer 20300

	Under Section 35 of the Subdivision Act 1988									
Loca	ation o	f Land			Council Certification a	nd Endorsoment				
Paris	sh: Mari	byrnong		6 0						
Town	nship: -			Council Na	me: City of Keilor	Ref: S. 3052				
Sect	ion: 27			A. This is a	plan under Section 35 of the Subdiv	vision Art 1988 which does not				
Crow	n Allot	ment: A(Part)		create ai	ny additional lots.	Mich des not				
Crow	n Porti	on:		B. This plan	B. This plan is exempt from Part 3 of the Subdivision Act 1988.					
				C. This is a	plan under Section 35 of the Subdiv	ision Act 1988 which creates (an)				
LTO	base re	cord: Litho 2 (3061)		-additional	l lot(s).					
	Refere	AND TOTAL			fied under Section 6 of the Subdivisi					
) Fol.291			fied under Section 11(7) of the Subdi					
		eference: LP. 89650 Lot		F. Date of o	riginal certification under Section 6.					
Post (At t	al Addr ime of su	ess: Robertsons Roac bdivision) Taylors Lakes	l,	G. This is a Subdivisio	statement of compliance issued unde n Act 1988.	er section 21 of the				
AMG (Of a	Co-ordi pprox. ce	nates E 303 500 ntre of plan) N 5825 800	Zone 55	. Council d - Council s Date		•				
	Ve	sting of Roads or Reser	ves	1800.00						
approprie	ate vesting	s vest in the council/body/person date is recorded or transfer regi ed thus (%) vest upon registration	stered. Only roo	ا ماد	ed under section 11(7) of the Subdivis	sion Act 1988.				
Allower	Identifie			Council d						
RE	RESERVE No. 1 MINISTER OF SCHOOL EDUCATION				Council seal Date / /					
			N	otations The						
Depth	Limitation	s Does not apply		1 STUUIIIU	s is not a staged subdivision nning permit No.					
Land t	o be acq	uired by compulsory process:	Nil							
		uired by agreement: Reserve		135						
	The land being subdivided is enclosed within thick									
			thick		plan is based on survey d where applicable)					
ALL THE	ous lines LAND IS	TO BE AQUIRED FREE FROM ALL			The state of the s	t-l				
ENCUME THIS	3RANCES	OTHER THAN ANY EASEMENTS	SPECIFIED ON	in Proclaimed S	s been connected to permanent mark urvey Area no.	s nots).				
			Easement l							
Legen		A - Appurtenant Easement			ncumbering Easement (Road)	LTO use only				
Easem	ents marl	ked (+) are created upon regi ked (*) are created when the ked (+) are removed when the	appropriate	vestina date is recor	ded or transfer registered. rded or transfer registered.	Statement of compliance/ Exemption Statement				
	Easemen	100 mm	Width		***	T Descrived				
Symbol	Reference		(Metres)	Origin	Land Benefited/in Favour Of	Received				
	A-1	Drainage	2.01	.P. 89650	Lots in LP. 89650					
*	E-1	Drainage		his plan	City of Keilor	Date: 7 / 7 / 92				
+	E-2	Sewerage DRAINAGE		This plan THIS PLAN	Melbourne Water CITY OF KEILOR	LTO upo cali				
	+ E-2 DRAINAGE 2 THIS			THIS PLAN	MELBOURNE WATER	LTO use only				
=						PLAN REGISTERED				
2013-1-1-1-1-1-1-1-1-1-1-1-1-1-1-1-1-1-1-		Vesting Dates & Trai		ration Dates of	Acquired Land	TIME				
Land a	ffected	Land acquired by agreement	- LIO Lete	rence of transfers o		DATE: 8 / 2 / 9.3				
		Date of registration of transfer	notificati	ons of vesting dates	Signature	Alt area of				
Reserve	No. 1	7 / 6 / 93	S 5 2 2 8 0 7	A		Assistant Registrar of Titles.				
serve 50						Sheet 1 of 2 Sheets				
/										
/			1							
* _	LI'	TTLE & BROSNAN	LICENS	ED SURVEYOR (PRINT	PETER F. SULLIVAN	DATE /				
્ય Mar	-	A.C.N. 005 434 855		UDE		DATE / /				
7		SURVEYORS, ENGINEERS AND DEVELOPMENT CONSULTANT	S		DATE 14 / 4 / 1992	COUNCIL DELEGATE SIGNATURE				
k	189 TE	JOHNSTON STREET, FITZROY, 3 LEPHONE: 417-7311 FAX, 417-1	065. REF.	11434-3	VERSION 1	Original sheet size A3				
		THE		TO SHAP .		Singillar Silver Size AS				

Stage No

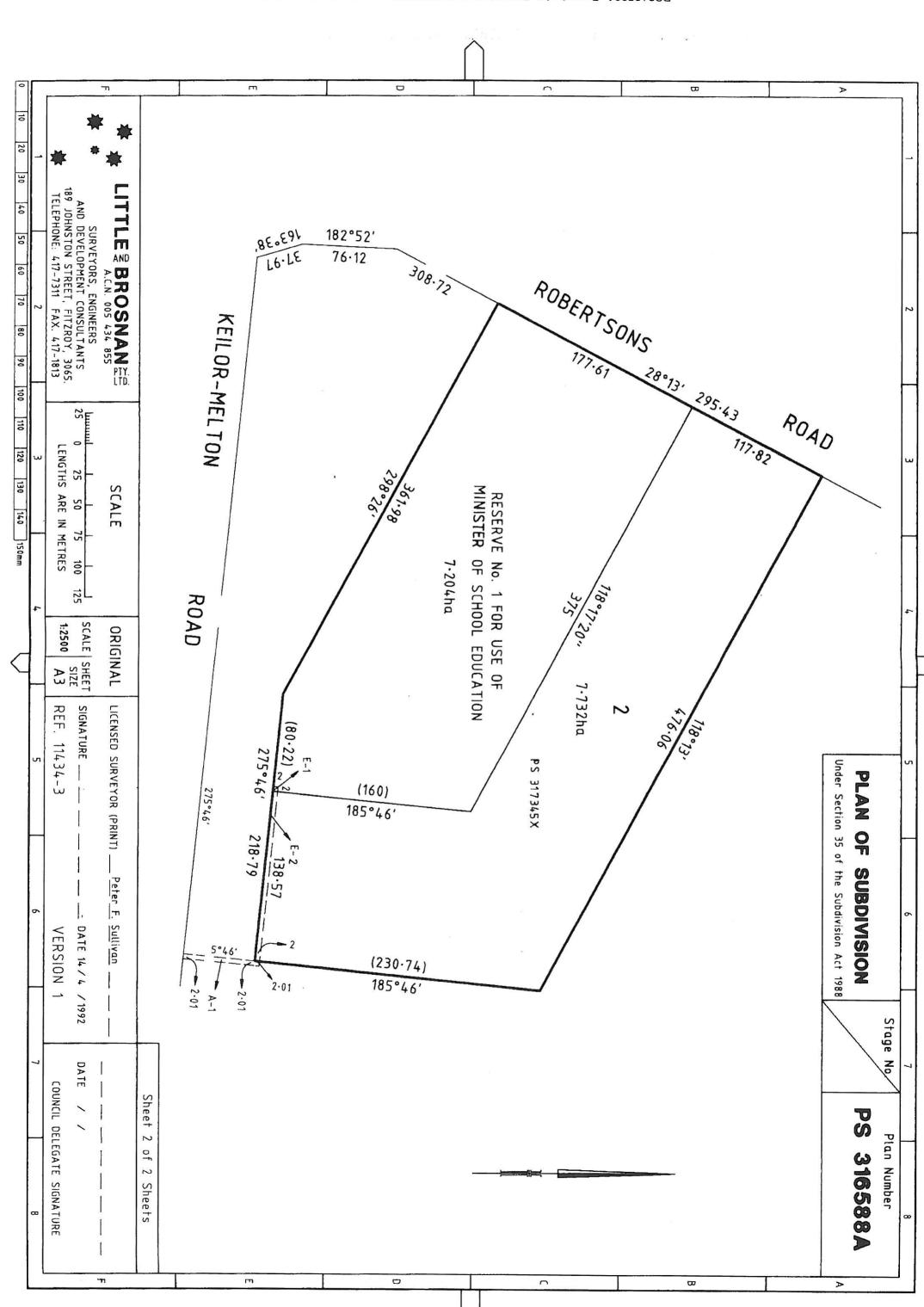
PLAN OF SUBDIVISION

LTO use only

EDITION 3

Plan Number

PS 316588A



			,			
			,			
,						
	,					
8						
	4					
	ł					
GSN	2			S522807A	VESTING	RESERVE No.1
Mail	2			PS 317345 X	SUBDIVISION	LOT 2
SIGNATURE OF ASSISTANT REGISTRAR OF TITLES	NEW EDITION NUMBER	DATE AND TIME ENTERED DATE TIME	DATE A	DEALING REFERENCE	MODIFICATION	LAND
BER 38 A	PLAN NUMBER PS 316588 A	ر م		ABLE OR CHANGES	MODIFICATION TABLE RECORD OF ALL ADDITIONS OR CHANGES TO THE PLAN	

-				·	T	•			
BER 38 A	SIGNATI'RE OF ASSISTANT REGISTRAR	OF TITLES	GSN						
PLAN NUMBER PS 316588 A	NEW EDITION	2	£						
S a	AD TIME SRED	TIME							
,	DATE AND TIME ENTERED	DATE							
ABLE OR CHANGES	DEALING REFERENCE	PS 317345 X	S522807A	2					
MODIFICATION TABLE RECORD OF ALL ADDITIONS OR CHANGES TO THE PLAN	MODIFICATION	SUBDIVISION	VESTING				,		
	LAND	LOT 2	RESERVE No.1						

CONTINUED AS A COMPUTER FOLIO

ORIGINAL

NOT TO BE TAKEN FROM THE OFFICE OF TITLES



register book VOL. 10133_{FOL.} 468

Certificate of Title

UNDER THE "TRANSFER OF LAND ACT"

THE MINISTER OF THE CROWN FOR THE TIME BEING ADMINISTERING THE

EDUCATION ACT 1958 is the proprietor of an estate in fee simple
subject to the encumbrances notified hereunder in all that land in
the Parish of Maribyrnong being Reserve No. 1 on Plan of
Subdivision No. 316588A -

Derived From S522807A Vol. 8870 Fol. 291

7/6/93

Assistant Registrar of Titles



ENCUMBRANCES REFERRED TO

Any encumbrances created by Section 98 of the Transfer of Land Act 1958 or Section 24 of the Subdivision Act 1988-

Any other encumbrances shown or entered on the said Plan-

A'BECKETT LAW SEARCHING SERVICE



T10133-468-1-7

SEE PS316588A FOR BOUNDARIES AND OTHER DETAILS

CONTINUED AS A COMPUTER FOLIO

THIS IS A SUPERSEDED FOLIO OF THE REGISTER. Both text and diagram for this Folio have been fully converted to a computer Folio.

FULLY CONVERTED TITLE

10133/468, Page 2 of 2, Printed 10:12 19/08/2010, Search Enquiry 0805899, Customer 20300

VOL. 8870 FOL. 291

Certificate of Citle

UNDER THE "TRANSFER OF LAND ACT"

Issued under Regulation 12 on the approval of the above Plan of Subdivision

Swistoggart

Assistant Registrar of Titles

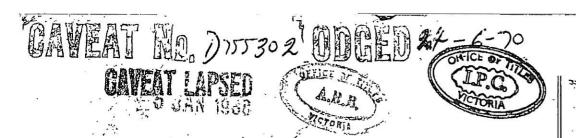
ENCUMBRANCES REFERRED TO

As to any land coloured blue

THE EASEMENTS (if any) existing over --the same by virtue of Section 98 of ---the Transfer of Land Act ----

DERIVED FROM VOL.6612 FOL.395 29/3/'71.

PLAN PS 316588 A X35 AFFECTS LAND HEREIN



EWIS LESTIE WELSH DIED ON 2/9/84 PROBATE OF HIS WILL HAS BEEN GRANTED TO OLIVE FREDA MAVIS WELSH OF SYDENHAM, & NEVILLE LESLIE WELSH OF COIMADAI RD. DIGGERS REST REGISTERED 26/2/85 L532941H



MORTGAGE

BALLAW MINEES PTY. LTD.



PROPRIETOR

BALLAW NOMINEES PTY. LTD. OF 4/426

BURWOOD HWY. WANTIRNA SOUTH

REGISTERED 12/12/-90

R134552K



THE MINISTER FOR SCHOOL EDUCATION HAS LODGED A STATEMENT PURSUANT TO SECTION 110 OF THE PLANNING AND ENVIRONMENT ACT 1987

AFFECTING THE LAND HEREIN REGISTERED 24/6/92

R979224A

transferred to new C/T



TRANSFER AS TO PART No. 3522807 registered 7-6-93 CANCELLED AS TO PART See Val. 10133 Fol. 468 Being RES. ONE ON PS 316588 AT

ASTO BAZANCE 101469 CANCELLED, SEE VOL10133 WHICH IS ISSUED PURSUANT TO SECTION 32 (2) ACT. 6399 REGISTERED. 7-6-93 Being LOT 2 on PS 316588 A.

MINISTRY

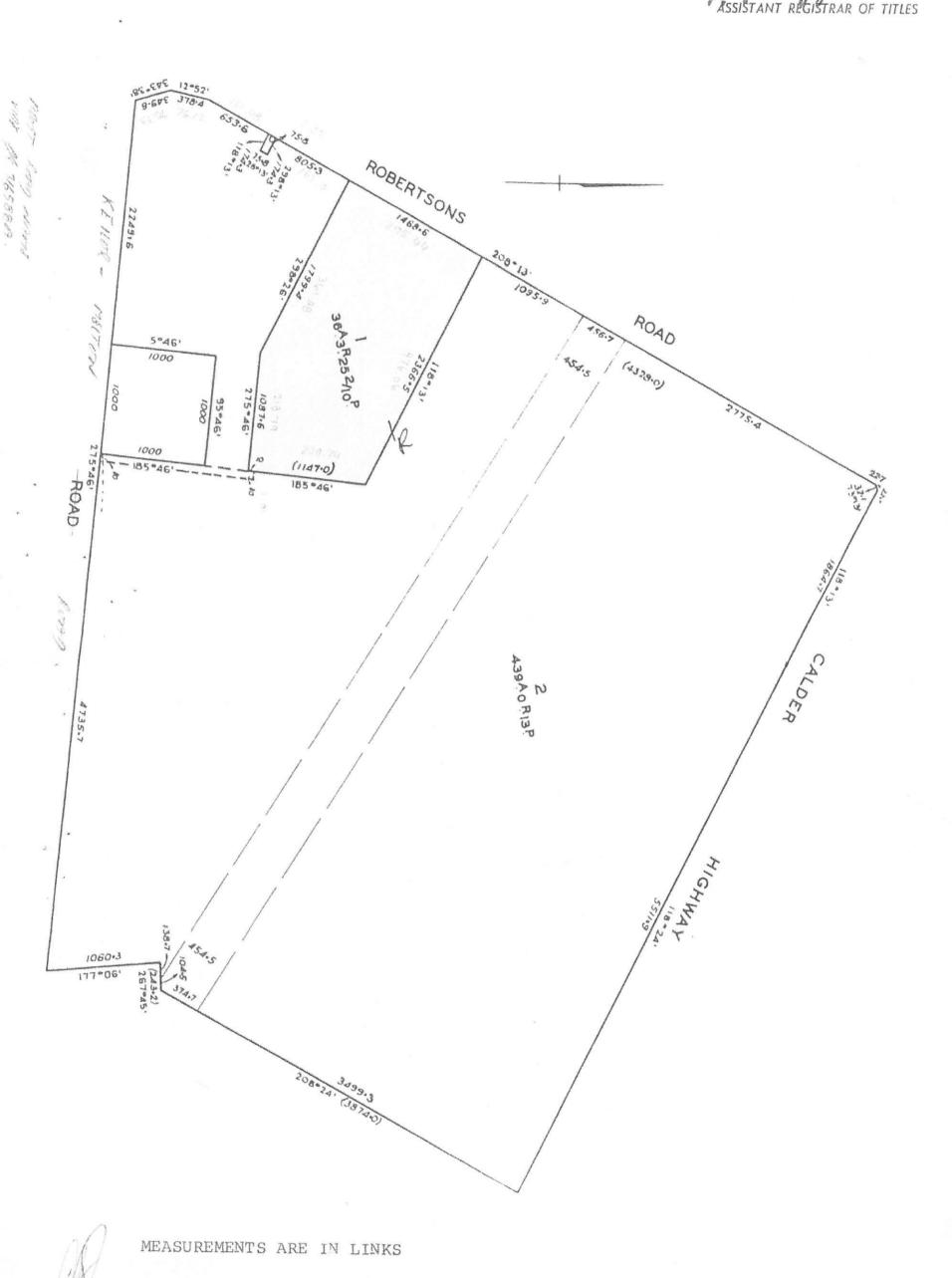



T08870-291-1-8

F. 291

CERTIFICATE OF TITLE VOL. 8870 FOL. 291

ASSISTANT REGISTRAR OF TITLES







THE PARTY OF THE P

Entered in the Register Books

vol. 6612 Fol. 1322395

Certificate of Citle,

UNDER THE "TRANSFER OF LAND ACT 1928."

Dated the

Twelfth

day of

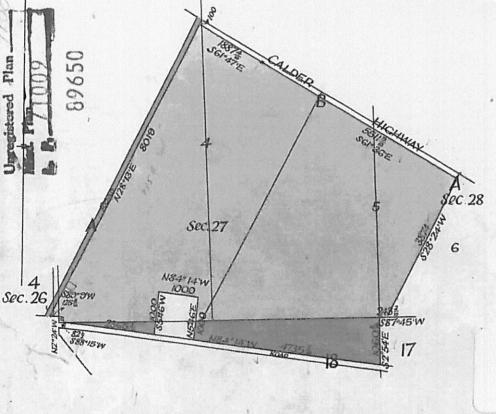
March.

One

374431

thousand nine hundred and forty-three.

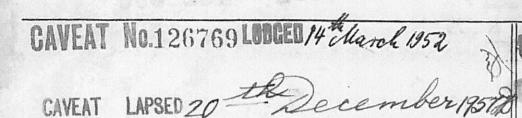
Assistant Registrar of Titles.
ENCUMBRANCES REFERRED TO.



T06612-395-1-7

The Measurements are in links

A'BECKETT LAW SEARCHING SERVICE



Red lak No. 544 6001 William Grahus Jonethan of 4 Has Hausthorn of the proprietors named bernin is en of y Havison Crescent by dertion of the Commissioner of Titles, now teritional as Sole proprietor of the land authorised herein. DATE OF 1953

Lewis Leslie Welsh of Sydenham Garnier and Grazier is

now the proprietor of the within described estate by transfer registered on 20 December 195 and numbered | 456748

to THE COMMERCIAL BANKING COMPANY

Assistant Registrar of fitles,

Assistant Registrar of Time-

Registered oth August 19 Numbered B25584



TRANSFER AS TO PART No. C400838 ristored 12 TH January 1966 Sec Vol. 8611Fol. 440



Entone

STATE ELECTRICITY COMMISSION

section 57 of Transfer of Land Act set of Mathemation relating to the compulsory acquistsement over land herein. 28 APR 1969

3 MAY 1969

(Plan with letter)



NO. D 5282420BCED 9 OCT 1969

Asserting post of the land berein town See plan Caveat transferred to new C/T

> TRANSFER AS TO PART NO 043.16300 972

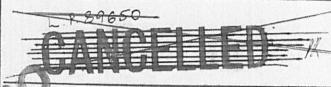
10 0755302 [MMCEN 24 JUN 1970 ting part of the land herein 10+ 2 on p/s 71009

Caveat transferred to new C/C

CANCILLED AS TO PART Purposite to Regulation 12 and Titles issued as set out hereunder on 29th MARCH 1971.

Lots ONE to 2 in Vol 8870 Fol to Vol 8870 For 292


L. P. 89650




LEWIS LESLIE WELSH DIED ON 2/9/84 PROBATE OF HIS WILL HAS BEEN GRANTED TO OLIVE FREDA MAVIS WELSH OF SYDENHAM & NEVILLE LESLIE WELSH OF COIMADAI RD. DIGGERS REST REGISTERED 26/2/85

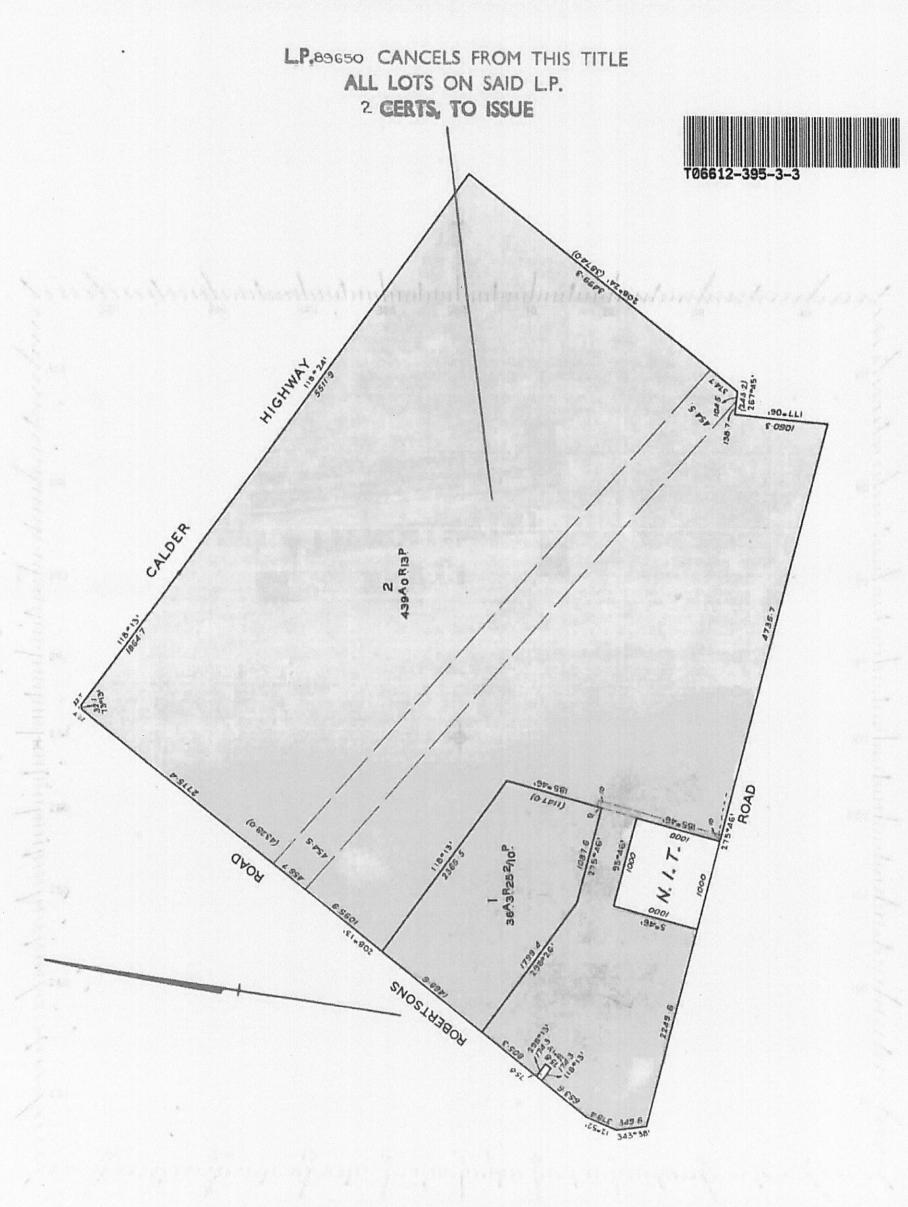
L532941H












L.P. 89650

Sheet 2



Voi3586Fol. 717106 GANGELLED

Certificate of Citle,

UNDER THE "TRANSFER OF LAND ACT 1890."

JOHN BAKEWELL McARTHUR of Hosies Hotel Elizabeth Street Melbourne Licensed Victualier is -

now the proprietor of an Estate in Fee-simple, subject to the Encumbrances notified hereunder in All that piece of Land, delineated and coloured red on the map in the margin containing Four hundred and fifty-one acres Three roods and Twenty-four perches or thereabouts being part of Lots 4 and 5 on Plan of Subdivision No.4455 lodged in the Office of Titles and being part of Crown Allotment four Section twenty-six part of Crown Allotments A and B Section twenty-seven and part of Crown Allotment A Section twenty-eight and part of a closed Government Road Parish of Maribyrnong County of Bourke Together with a right of carriage way over the road colored brown on the said map -----

Dated the Thirteenth thousand nine hundred and twelve.

Sec 26

4

145

5 88°15W

5 88°15W

5 88°15W

7

lay of March

ENCUMBRANÇES REFERRED

As to aforesaid part of Allotments A and B Section twenty-seven and A --Section twenty-eight - - SPECIAL RAILWAY CONDITION contained in Crown Grants to James Robertson 7 7 -

A'BECKETT LAW SEARCHING SERVICE




T03586-106-1-6

The Measurements are in lines

Nature of Instrument.	Day and Hour of its Production.	Names of the Parties to it.	Number or Symbol thereon.
TRANSFER AS TO PARTHE PRESIDENT COUNCILLORS AND MATERAYERS OF		TRANSFER AS TO BALANCE to he Starold Ellioth Gunder and His	then Junker
CANCELLED AS TO PART	numbered 1474488	Athur Junter	registered
Val 5714 Fol. 11426	83	cancelled See Certificate of Title-	980335
Ass	Stant Registrar of Titles	Assistant Registrar of Titles. Assistant Registrar	
MORTGAGE 16	tadik Koguztered	1943	GANGE
10th December 185	Porjetron of Titles	Assistant Registrar of Titles.	
TRANSPER AS TO PART			
cance March 1938	1680887		
Vol. 6183	49 Millenn		
area: 7 1 24 ASSIST	ant Registrar of Titles	Assistant Registrar of Titles.	
AVEAT No. 101099 LODE	grafanuary 1942	7.	
Sol .		Assistant Registrar of Titles.	
John Bahewell		Abdidunt Registrar of Times.	
has been granted to Katrin of Majestic Mancions Filtron Vandom Equity TRUSTEES EXECUTIONS 400 ACT 472 Bourke Street Mellon	a Marion Marthur Street St Kilda Widow		
Betad , 12	Horsewison and Registrar of Titles		
CAVEAT NO111129LODG	10/	Assistant Registrar of Titles.	
NVEAT No.////29 LAPSED			
	A)		
		Assistant Registrar of Titles.	
the control of the same to proper succession			

SCALE: 20 CHAINS Vol. 3586 fol. - 106 .. 3686 - -050 NOTE DATUM OF STE 3586/106 Su 27 17-1-24





© State of Victoria. This publication is copyright. No part may be reproduced by any process except in accordance with the provisions of the Copyright Act and for the purposes of Section 32 of the Sale of Land Act 1962 or pursuant to a written agreement. The information is only valid at the time and in the form obtained from the LANDATA® System. The State of Victoria accepts no responsibility for any subsequent release, publication or reproduction of the information.

HISTORICAL SEARCH STATEMENT

Produced 19/08/2010 10:10 AM

Volume 02917 Folio 387

Folio Creation: Created as paper folio continued as computer folio

Parent titles :

Volume 00228 Folio 458 to Volume 00228 Folio 465





Account: 20300 Order: 10805885



© State of Victoria. This publication is copyright. No part may be reproduced by any process except in accordance with the provisions of the Copyright Act and for the purposes of Section 32 of the Sale of Land Act 1962 or pursuant to a written agreement. The information is only valid at the time and in the form obtained from the LANDATA® System. The State of Victoria accepts no responsibility for any subsequent release, publication or reproduction of the information.

HISTORICAL SEARCH STATEMENT

RECORD OF ALTS DEALINGS

Date Lodged for Date Recorded

Dealing

Imaged Dealing Type and

Details

RECORD OF VOTS DEALINGS

Date Lodged for Date Recorded

Dealing

Imaged

Registration

Registration

on Register

31/03/2006

on Register

AE270840M

RECTIFICATION LAND - PARENT FOLIOS

31/03/2006

31/03/2006

31/03/2006

AE270841K

RECTIFICATION-PROPRIETOR NAME/ADDRESS

RESULTING PROPRIETORSHIP:

Estate Fee Simple Joint Proprietors

> ALEXANDER OLIVER of QUEEN STREET MELBOURNE MALCOLM ROBERTSON of JANDRA STATION NEAR BOURKE NSW Legal Personal Representative(s) of JAMES ROBERTSON deceased Y004560A 22/06/1915

STATEMENT END



Account: 20300 Order: 10805885



© State of Victoria. This publication is copyright. No part may be reproduced by any process except in accordance with the provisions of the Copyright Act and for the purposes of Section 32 of the Sale of Land Act 1962 or pursuant to a written agreement. The information is only valid at the time and in the form obtained from the LANDATA® System. The State of Victoria accepts no responsibility for any subsequent release, publication or reproduction of the information.

HISTORICAL SEARCH STATEMENT

VOTS Snapshot

Volume 02917 Folio 387 124017374097Q Produced 31/03/2006 10:37 am

LAND DESCRIPTION

Lot 1 on Title Plan 878304S (formerly known as part of Crown Allotment 1 Section 26 Parish of Maribyrnong).

PARENT TITLE Volume 00228 Folio 465

Created by instrument 1033440R 24/07/1902

REGISTERED PROPRIETOR

Estate Fee Simple Joint Proprietors

ALEXANDER OLIVER of QUEEN STREET MELBOURNE
MALCOLM ROBERTSON of JANDRA STATION NEAR BOURKE Legal Personal
Representative(s) of JAMES ROBERTSON deceased
Y004560A 22/06/1915

ENCUMBRANCES, CAVEATS AND NOTICES

CAVEAT 0016758 22/08/1888

Caveator
WILLIAM JAMES RIMTING
WILLIAM THOMAS WRIGHT
Capacity PURCHASER/FEE SIMPLE
Lodged by
MESSRS BEAKE & RIGGALL
Notices to

Any encumbrances created by Section 98 Transfer of Land Act 1958 or Section 24 Subdivision Act 1988 and any other encumbrances shown or entered on the plan set out under DIAGRAM LOCATION below.

DIAGRAM LOCATION

SEE DIAGRAM ON IMAGED FOLIO VOLUME 2917 FOLIO 387 FOR FURTHER DETAILS AND BOUNDARIES

MESSRS BEAKE & RIGGALL of 42 WILLIAM STREET MELBOURNE



Account: 20300 Order: 10805885

APPENDIX C. ZONING DATA

See HUME PLANNING SCHEME PCRZ **GWZ PCRZ** GWZ See HUME PLANNING SCHEME SUZ1 See MELTON PLANNING SCHEME **PCRZ PCRZ** SUZ1 **RCZ** GWZ MUZ IN3Z IN3Z See MELTON PLANNING SCHEME **PPRZ** PUZ2 CDZ1 RDZ1 This publication is copyright. No part may be reproduced by any process except in accordance with the provisions of the Copyright Act. \bigcirc State of Victoria. This map should be read in conjunction with additional Planning Overlay Maps (if applicable) as indicated on the INDEX TO MAPS. INDEX TO ADJOINING METRIC SERIES MAP Business Business 1 Zone RDZ1 Road Zone - Category 1 Residential UFZ Urban Floodway Zone Industrial Mixed Use Zone AUSTRALIAN MAP GRID ZONE 55 Residential 1 Zone IN3Z Industrial 3 Zone Public Land PCRZ Public Conservation And Resource Gwz Green Wedge Zone Rural Conservation Zone PPRZ Public Park And Recreation Zone Public Use Zone - Education Comprehensive Development Zone -Schedule 1 PuZ1 Public Use Zone - Service And Utility SUZ1 Special Use Zone - Schedule 1 PUZ4 Public Use Zone - Transport **AMENDMENT C95 PT.1** Printed: 7/12/2007 **ZONES** MAP No 1

36.01 18/06/2010 VC62

PUBLIC USE ZONE

Shown on the planning scheme map as **PUZ** with a number.

Purpose

To implement the State Planning Policy Framework and the Local Planning Policy Framework, including the Municipal Strategic Statement and local planning policies.

To recognise public land use for public utility and community services and facilities.

To provide for associated uses that are consistent with the intent of the public land reservation or purpose.

36.01-1

Table of uses

18/06/2010 VC62

Section 1 - Permit not required

USE	CONDITION
Apiculture	Must meet the requirements of the Apiary Code of Practice, May 1997.
Carnival	Must meet the requirements of 'A 'Good Neighbour' Code of Practice for a Circus or Carnival, October 1997.
Circus	Must meet the requirements of 'A 'Good Neighbour' Code of Practice for a Circus or Carnival, October 1997.
Greenhouse gas sequestration	Must meet the requirements of Clause 52.08-6.
Greenhouse gas sequestration explo	ration
Mineral exploration	
Mining	Must meet the requirements of Clause 52.08-2.
Natural systems Railway	
Railway station	The total leasable floor area for the selling of food, drink and other convenience goods and services must not exceed 50 square metres.
Road	
Search for stone	Must not be costeaning or bulk sampling.
Telecommunications facility	Buildings and works must meet the requirements of Clause 52.19
Tramway	
Any other use	The use must be for the purpose described in the table to Clause 36.01-6 which corresponds to the notation on the planning scheme map.
	The use must be carried out by or on behalf
	·

PUBLIC USE ZONE PAGE 1 OF 3

USE	CONDITION
	of the public land manager.

Section 2 - Permit required

USE CO	ONDITION
--------	----------

Section 3 - Prohibited

USE

Nil

36.01-2 Permit requirement

19/01/2006 VC37

A permit is required to:

- Construct a building or construct or carry out works for any use in Section 2 of Clause 36.01-1. This does not apply to navigational beacons and aids.
- Subdivide land.

36.01-3 Application requirements

19/01/2006 VC37

An application for a permit by a person other than the relevant public land manager must be accompanied by the written consent of the public land manager, indicating that the public land manager consents generally or conditionally either:

- To the application for permit being made.
- To the application for permit being made and to the proposed use or development.

36.01-4 Decision guidelines

19/01/2006 VC37

Before deciding on an application to use or subdivide land, construct a building or construct or carry out works, in addition to the decision guidelines in Clause 65, the responsible authority must consider, as appropriate:

- The State Planning Policy Framework and the Local Planning Policy Framework, including the Municipal Strategic Statement and local planning policies.
- The comments of any Minister or public land manager having responsibility for the care or management of the land or adjacent land.
- Whether the development is appropriately located and designed, including in accordance with any relevant use, design or siting guidelines.

36.01-5 Permit not required

19/01/2006 VC37

A permit is not required to use land, or to construct a building or construct or carry out works on land, listed in a schedule to this zone, provided any condition in the schedule is complied with.

PUBLIC USE ZONE PAGE 2 OF 3

36.01-6 Table of public land use

19/01/2006 VC37

SHOWN ON THE PLANNING SCHEME MAP	PURPOSE OF PUBLIC LAND USE
PUZ1	Service & Utility
PUZ2	Education
PUZ3	Health & Community
PUZ4	Transport
PUZ5	Cemetery/Crematorium
PUZ6	Local Government
PUZ7	Other public use

36.01-7 Advertising signs

15/12/2008 VC50

Advertising sign requirements are at Clause 52.05. This zone, except for the PUZ4 (Transport), is in Category 4 unless a different requirement is specified in the schedule to this zone.

For land within the PUZ4 (Transport), the category of advertising control which applies is the category which applies to the adjoining zone nearest to the land. If land is equidistant from two or more adjoining zones, the least restrictive category applies.

Where the Road Zone is the nearest adjoining zone, a permit is required to display a sign.


Note:

Refer to the State Planning Policy Framework and the Local Planning Policy Framework, including the Municipal Strategic Statement, for strategies and policies which may affect the use and development of land.

Check whether an overlay also applies to the land.

Other requirements may also apply. These can be found at Particular Provisions.

PUBLIC USE ZONE PAGE 3 OF 3





Signs of former racing track in elevation and vegetation



Line of windbreak trees



Rubbish collecting along line of windbreak trees



Dumped material being used for a cubby in the windbreak trees



Possible asbestos amongst dumped material



Basalt floater



Basalt piles being used to dump unwanted material



Basalt piles being used to dump unwanted material



Dumped unwanted material – exhaust system



Dumped unwanted material - bricks and concrete



Dumped unwanted material – mattress



Issue	CARMS No	Municipality	Locality	Address	Completed	Avail. to view
Certificate	27388-1	BOROONDARA CITY COUNCIL	KEW	FORMER YORKSHIRE BREWERY 3 WELLINGTON STREET	04 Oct 1995	✓
Certificate	45727-1	BOROONDARA CITY COUNCIL	KEW EAST	18 WINDELLA AVENUE	30 Oct 2001	✓
Statement	62622-1	BOROONDARA CITY COUNCIL	KEW EAST	790 HIGH STREET	08 Jul 2008	✓
Statement	45933-1	BOROONDARA CITY COUNCIL	SURREY HILLS	164 UNION ROAD	13 Jul 2001	✓
Certificate	38251-28	BRIMBANK CITY COUNCIL	ALBION	FORMER ALBION EXPLOSIVES FACTORY SITE STATION ROAD	14 Nov 2005	✓
Statement	29419-2	BRIMBANK CITY COUNCIL	ARDEER	SUSPENSION STREET	14 Oct 1997	✓
Certificate	52881-1	BRIMBANK CITY COUNCIL	ARDEER	14-16-80-84 FORREST STREET	01 Dec 2003	✓
Statement	52881-2	BRIMBANK CITY COUNCIL	ARDEER	86 FORREST STREET	01 Dec 2003	
Certificate	59808-1	BRIMBANK CITY COUNCIL	CAIRNLEA	100 FURLONG ROAD	23 Jun 2006	✓
Certificate	38251-30	BRIMBANK CITY COUNCIL	CAIRNLEA	ALBION EXPLOSIVES FACTORY SITE STATION ROAD	26 Jun 2006	✓
Certificate	38251-29	BRIMBANK CITY COUNCIL	CAIRNLEA	ALBION EXPLOSIVES FACTORY SITE STATION ROAD	21 Mar 2006	✓
Statement	38251-36	BRIMBANK CITY COUNCIL	CAIRNLEA	INDO-CHINESE ELDERLY REFUGEES AGED CARE CENTRE CNR NOBEL BANKS DRIVE & CAIRNLEA DRIVE	17 Mar 2010	✓
Certificate	22780-1	BRIMBANK CITY COUNCIL	DEER PARK	CNR ROBINSONS & FOLEYS RDS	26 Oct 1994	
Certificate	50311-1	BRIMBANK CITY COUNCIL	DEER PARK	CORNER (NW) MT DERRIMUT AND FOLEYS ROADS	06 Jun 2003	✓
Certificate	41929-1	BRIMBANK CITY COUNCIL	DEER PARK	FITZGERALD ROAD	24 Nov 2000	✓
Certificate	62513-1	BRIMBANK CITY COUNCIL	DEER PARK	160 ROBINSONS ROAD	14 Sep 2007	✓
Statement	57017-1	BRIMBANK CITY COUNCIL	DEER PARK	170 ROBINSONS ROAD	24 Jul 2006	✓
Certificate	50051-1	BRIMBANK CITY COUNCIL	DEER PARK	FOLEY PARK ESTATE FOLEYS ROAD	09 Jan 2003	

Printed 2/08/2010 8:10:12 AM Page 9 of 125

Issue	CARMS No	Municipality	Locality	Address	Completed	Avail. to view
Statement	22129-2	BRIMBANK CITY COUNCIL	DEER PARK	FORMER ICI LAND WESTERN RING ROAD	01 Mar 1999	✓
Certificate	60096-2	BRIMBANK CITY COUNCIL	DEER PARK	RAILWAY RESERVE LOTS 1-4 FOLEYS ROAD	20 Apr 2009	✓
Certificate	60096-1	BRIMBANK CITY COUNCIL	DEER PARK	RAILWAY RESERVE FOLLEYS ROAD CRN ROBINSONS RD LOT 1 FOLEYS ROAD	10 May 2007	✓
Statement	24325-1	BRIMBANK CITY COUNCIL	DEER PARK	WESTERN RING ROAD BALLARAT ROAD	23 Sep 1994	✓
Certificate	32012-1	BRIMBANK CITY COUNCIL	KEALBA	STENSON ROAD	05 Nov 1997	✓
Statement	40574-1	BRIMBANK CITY COUNCIL	MAIDSTONE	10 OMAR STREET	02 Feb 2000	✓
Certificate	18371-1	BRIMBANK CITY COUNCIL	NORTH SUNSHINE	QUARRY DUKE STREET	29 Jun 1993	✓
Certificate	30573-1	BRIMBANK CITY COUNCIL	ST ALBANS	TAYLORS ROAD	13 Feb 1997	✓
Certificate	54778-1	BRIMBANK CITY COUNCIL	ST ALBANS	2 REGAN STREET	26 Mar 2004	✓
Statement	51152-1	BRIMBANK CITY COUNCIL	ST ALBANS	311 MAIN ROAD	18 Feb 2003	✓
Statement	38251-19	BRIMBANK CITY COUNCIL	ST ALBANS	ALBION EXPLOSIVES FACTORY SITE STATION ROAD	08 Jan 2003	✓
Certificate	38251-25	BRIMBANK CITY COUNCIL	ST ALBANS	ALBION EXPLOSIVES FACTORY SITE STATION ROAD	03 Jun 2002	✓
Certificate	38251-12	BRIMBANK CITY COUNCIL	ST ALBANS	ALBION EXPLOSIVES FACTORY SITE STATION ROAD	16 Jan 2002	✓
Statement	38251-20	BRIMBANK CITY COUNCIL	ST ALBANS	ALBION EXPLOSIVES FACTORY SITE STATION ROAD	20 Dec 2001	
Certificate	38251-11	BRIMBANK CITY COUNCIL	ST ALBANS	ALBION EXPLOSIVES FACTORY SITE STATION ROAD	05 Nov 2001	✓
Statement	38251-21	BRIMBANK CITY COUNCIL	ST ALBANS	ALBION EXPLOSIVES FACTORY SITE STATION ROAD	11 Oct 2001	✓
Certificate	38251-10	BRIMBANK CITY COUNCIL	ST ALBANS	ALBION EXPLOSIVES FACTORY SITE STATION ROAD	09 Aug 2001	✓
Statement	38251-10B	BRIMBANK CITY COUNCIL	ST ALBANS	ALBION EXPLOSIVES FACTORY SITE STATION ROAD	09 Aug 2001	

Printed 2/08/2010 8:10:12 AM Page 10 of 125

Issue	CARMS No	Municipality	Locality	Address	Completed	Avail. to view
Statement	38251-6	BRIMBANK CITY COUNCIL	ST ALBANS	ALBION EXPLOSIVES FACTORY SITE STATION ROAD	05 Jul 2001	✓
Certificate	38251-7	BRIMBANK CITY COUNCIL	ST ALBANS	ALBION EXPLOSIVES FACTORY SITE STATION ROAD	15 Jun 2001	✓
Certificate	38251-24	BRIMBANK CITY COUNCIL	ST ALBANS	ALBION EXPLOSIVES FACTORY SITE STATION ROAD	18 May 2001	✓
Statement	38251-17A	BRIMBANK CITY COUNCIL	ST ALBANS	ALBION EXPLOSIVES FACTORY SITE STATION ROAD	08 Mar 2001	
Statement	38251-17B	BRIMBANK CITY COUNCIL	ST ALBANS	ALBION EXPLOSIVES FACTORY SITE STATION ROAD	08 Mar 2001	
Statement	38251-5	BRIMBANK CITY COUNCIL	ST ALBANS	ALBION EXPLOSIVES FACTORY SITE STATION ROAD	31 Jan 2001	✓
Statement	38251-16	BRIMBANK CITY COUNCIL	ST ALBANS	ALBION EXPLOSIVES FACTORY SITE STATION ROAD	18 Jan 2001	✓
Statement	38251-14	BRIMBANK CITY COUNCIL	ST ALBANS	ALBION EXPLOSIVES FACTORY SITE STATION ROAD	22 Dec 2000	✓
Certificate	38251-15	BRIMBANK CITY COUNCIL	ST ALBANS	ALBION EXPLOSIVES FACTORY SITE STATION ROAD	27 Nov 2000	✓
Certificate	38251-4	BRIMBANK CITY COUNCIL	ST ALBANS	ALBION EXPLOSIVES FACTORY SITE STATION ROAD	17 Jul 2000	✓
Statement	38251-3A	BRIMBANK CITY COUNCIL	ST ALBANS	ALBION EXPLOSIVES FACTORY SITE STATION ROAD	31 May 2000	
Statement	38251-3B	BRIMBANK CITY COUNCIL	ST ALBANS	ALBION EXPLOSIVES FACTORY SITE STATION ROAD	31 May 2000	
Certificate	38251-3	BRIMBANK CITY COUNCIL	ST ALBANS	ALBION EXPLOSIVES FACTORY SITE STATION ROAD	31 May 2000	✓
Certificate	38251-1	BRIMBANK CITY COUNCIL	ST ALBANS	ALBION EXPLOSIVES FACTORY SITE STATION ROAD	23 Mar 2000	✓
Certificate	38251-2	BRIMBANK CITY COUNCIL	ST ALBANS	ALBION EXPLOSIVES FACTORY SITE STATION ROAD	15 Jun 1999	✓
Certificate	17281-7	BRIMBANK CITY COUNCIL	ST ALBANS	ALBION EXPLOSIVES FACTORY SITE STATION ROAD	06 May 1999	✓
Statement	17281-6	BRIMBANK CITY COUNCIL	ST ALBANS	ALBION EXPLOSIVES FACTORY SITE STATION ROAD	05 Mar 1997	✓
Certificate	17582-1	BRIMBANK CITY COUNCIL	ST ALBANS	ALBION EXPLOSIVES FACTORY SITE STATION ROAD	16 Apr 1993	✓

Printed 2/08/2010 8:10:12 AM Page 11 of 125

Issue	CARMS No	Municipality	Locality	Address	Completed	Avail. to view
Statement	38251-5B	BRIMBANK CITY COUNCIL	ST ALBANS	ALBION EXPLOSIVES FACTORY SITESITE STATION ROAD	31 Jan 2001	
Certificate	18349-1	BRIMBANK CITY COUNCIL	ST ALBANS	ALBION SITE RIVER STREET	14 Jul 1993	✓
Certificate	18338-1	BRIMBANK CITY COUNCIL	ST ALBANS	ALBION SITE RIVER STREET	30 Jun 1993	✓
Statement	22129-1	BRIMBANK CITY COUNCIL	ST ALBANS	ALBION SITE WESTERN RING ROAD	29 Mar 1993	✓
Certificate	56226-1	BRIMBANK CITY COUNCIL	ST ALBANS	CAIRNLEA TOWN CENTRE FURLONG ROAD	28 Jun 2005	✓
Certificate	22363-1	BRIMBANK CITY COUNCIL	ST ALBANS	FMR ALBION SITE, AREA	26 May 1993	✓
Certificate	17577-2	BRIMBANK CITY COUNCIL	ST ALBANS	FORMER ADI MARIBYRNONG FACILITY CNR WILLIAMSON RD & WESTS RD	13 May 1993	✓
Certificate	17577-1	BRIMBANK CITY COUNCIL	ST ALBANS	FORMER ADI MARIBYRNONG FACILITY CNR WILLIAMSON RD & WESTS RD	22 Mar 1993	✓
Certificate	17281-3	BRIMBANK CITY COUNCIL	ST ALBANS	FORMER ALBION EXPLOSIVES FACTORY SITE	05 Dec 1994	✓
Certificate	38251-7C	BRIMBANK CITY COUNCIL	ST ALBANS	FORMER ALBION EXPLOSIVES FACTORY SITE STATION ROAD	02 May 2002	
Statement	38251-7B	BRIMBANK CITY COUNCIL	ST ALBANS	FORMER ALBION EXPLOSIVES FACTORY SITE STATION ROAD	15 Jun 2001	
Statement	38251-7A	BRIMBANK CITY COUNCIL	ST ALBANS	FORMER ALBION EXPLOSIVES FACTORY SITE STATION ROAD	15 Jun 2001	
Certificate	38251-9	BRIMBANK CITY COUNCIL	ST ALBANS	FORMER ALBION EXPLOSIVES FACTORY SITE STATION ROAD	24 May 2001	✓
Statement	38251-18	BRIMBANK CITY COUNCIL	ST ALBANS	FORMER ALBION EXPLOSIVES FACTORY SITE STATION ROAD	12 Apr 2001	✓
Certificate	38251-8	BRIMBANK CITY COUNCIL	ST ALBANS	FORMER ALBION EXPLOSIVES FACTORY SITE STATION ROAD	06 Apr 2001	✓
Certificate	17281-8	BRIMBANK CITY COUNCIL	ST ALBANS	FORMER ALBION EXPLOSIVES FACTORY SITE STATION ROAD	05 May 2000	✓
Certificate	17281-9	BRIMBANK CITY COUNCIL	ST ALBANS	FORMER ALBION EXPLOSIVES FACTORY SITE STATION ROAD	26 Nov 1999	✓
Certificate	17281-5	BRIMBANK CITY COUNCIL	ST ALBANS	FORMER ALBION EXPLOSIVES FACTORY SITE STATION ROAD	02 Dec 1996	✓

Printed 2/08/2010 8:10:12 AM Page 12 of 125

Issue	CARMS No	Municipality	Locality	Address	Completed	Avail. to view
Statement	17281-4	BRIMBANK CITY COUNCIL	ST ALBANS	FORMER ALBION EXPLOSIVES FACTORY SITE STATION ROAD	02 Sep 1996	
Certificate	17281-1	BRIMBANK CITY COUNCIL	ST ALBANS	FORMER ALBION EXPLOSIVES FACTORY SITE STATION ROAD	21 Dec 1992	✓
Certificate	22719-1	BRIMBANK CITY COUNCIL	ST ALBANS	FORNER ALBION EXPLOSIVES FACTORY, STATION ROAD	30 Jun 1993	
Statement	28245-1	BRIMBANK CITY COUNCIL	SUNSHINE	CNR HAMPSHIRE & DERBY RDS	08 Feb 1996	✓
Statement	20812-1	BRIMBANK CITY COUNCIL	SUNSHINE	DEVONSHIRE ROAD	16 Feb 1994	✓
Statement	41719-1	BRIMBANK CITY COUNCIL	SUNSHINE	101-107 DEVONSHIRE ROAD	09 Nov 2000	✓
Statement	24014-1	BRIMBANK CITY COUNCIL	SUNSHINE	130 HAMPSHIRE ROAD	19 Oct 1994	✓
Statement	21865-1	BRIMBANK CITY COUNCIL	SUNSHINE	482 BALLARAT ROAD	16 Sep 1994	✓
Statement	39754-1	BRIMBANK CITY COUNCIL	SUNSHINE	ALBION CONCRETE BATCHING PLANT 528 BALLARAT ROAD	31 Mar 2001	
Statement	37704-1	BRIMBANK CITY COUNCIL	SUNSHINE	FORMER COUNCIL DEPOT 93 ANDERSON ROAD	03 Nov 1999	✓
Statement	49899-1	BRIMBANK CITY COUNCIL	SUNSHINE	FORMER TAFE COLLEGE CNR ANDERSON RD & MORRIS ST	22 Apr 2003	✓
Statement	31668-1	BRIMBANK CITY COUNCIL	SUNSHINE	POLICE AND COURTS COMPLEX, SUNSHINE 10 BALLARAT ROAD	15 Oct 1997	✓
Statement	31132-1	BRIMBANK CITY COUNCIL	SUNSHINE	SUNSHINE MARKET PLACE SITE ANDERSON RD, BALLARAT RD, RAILWAY RESERVE, DEVONSHIRE RD & HAMPSHIRE RD	08 Jan 1999	✓
Statement	31132-2	BRIMBANK CITY COUNCIL	SUNSHINE	SUNSHINE MARKET PLACE SITE ANDERSON ROAD	08 Jan 1999	
Statement	32430-1	BRIMBANK CITY COUNCIL	SUNSHINE	WESTEND MARKET 47 MCINTYRE ROAD	12 Jun 1998	✓
Certificate	57285-1	BRIMBANK CITY COUNCIL	SUNSHINE NORTH	46-50 FURLONG ROAD	13 Apr 2005	✓
Statement	37794-2	BRIMBANK CITY COUNCIL	SUNSHINE WEST	133A GLENGALA ROAD	21 Jun 2000	✓
Statement	24310-1	CAMPASPE SHIRE COUNCIL	ECHUCA	CNR MCKENZIE & EYRE STS	21 Sep 1994	✓

Printed 2/08/2010 8:10:13 AM Page 13 of 125

Issue	CARMS No	Municipality	Locality	Address	Completed	Avail. to view
Statement	57390-1	HORSHAM RURAL CITY COUNCIL	HORSHAM	FORMER GASWORKS SITE 120 WILSON STREET	28 Oct 2008	✓
Statement	41956-1	HORSHAM RURAL CITY COUNCIL	HORSHAM	FORMER HORSHAM SALEYARDS DARLOT STREET	22 Jul 2002	✓
Certificate	53327-1	HUME CITY COUNCIL	BROADMEADOWS	CNR BLAIR & PHILLIP STS	23 Dec 2004	✓
Statement	25852-4	HUME CITY COUNCIL	BROADMEADOWS	BROADMEADOWS ARMY CAMP FORMER MILITARY AREA CAMP ROAD	31 Oct 1995	
Certificate	35351-1	HUME CITY COUNCIL	BROADMEADOWS	FORMER EAST MEADOWS PRIMARY SCHOOL SITE CNR GOULBURN & CUTHBERT ST	25 May 1998	✓
Certificate	25852-3	HUME CITY COUNCIL	BROADMEADOWS	FORMER MILITARY AREA CAMP ROAD	31 Oct 1995	✓
Certificate	25852-2	HUME CITY COUNCIL	BROADMEADOWS	FORMER MILITARY AREA CAMP ROAD	31 Oct 1995	✓
Certificate	24293-1	HUME CITY COUNCIL	BROADMEADOWS	FORMER MILITARY AREA CAMP ROAD	07 Nov 1994	✓
Certificate	17563-1	HUME CITY COUNCIL	BROADMEADOWS	FORMER MILITARY AREA CAMP ROAD	27 Apr 1993	✓
Certificate	56205-2	HUME CITY COUNCIL	GREENVALE	FORMER ROYAL AUSTRALIAN NAVY AMMUNITION DEPOT SOMERTON ROAD	25 Sep 2009	✓
Statement	49132-1	HUME CITY COUNCIL	JACANA	36-44 EMU PARADE	26 May 2004	✓
Statement	64638-1	HUME CITY COUNCIL	SOMERTON	208 HUME HIGHWAY	26 Mar 2010	✓
Certificate	56205-4	HUME CITY COUNCIL	SOMERTON	FORMER ROYAL AUSTRALIAN NAVY AMMUNITION DEPOT SOMERTON ROAD	17 May 2008	✓
Certificate	56205-1	HUME CITY COUNCIL	SOMERTON	FORMER ROYAL AUSTRALIAN NAVY AMMUNITION DEPOT SOMERTON ROAD	01 Dec 2006	✓
Statement	56932-2	HUME CITY COUNCIL	SUNBURY	4-10 ANDERSON ROAD	06 Dec 2007	✓
Certificate	56932-1	HUME CITY COUNCIL	SUNBURY	4-10 ANDERSON ROAD	11 Feb 2005	✓
Certificate	59357-1	HUME CITY COUNCIL	SUNBURY	47-75 CORNISH STREET	30 Mar 2006	✓

Printed 2/08/2010 8:10:15 AM Page 41 of 125

Issue	CARMS No	Municipality	Locality	Address	Completed	Avail. to view
Certificate	25956-3	HUME CITY COUNCIL	SUNBURY	93-95 HORNE STREET	10 Oct 1997	✓
Statement	25956-1	HUME CITY COUNCIL	SUNBURY	93-95 HORNE STREET	19 Apr 1995	✓
Statement	25956-2	HUME CITY COUNCIL	SUNBURY	FORMER AMPOL SITE 93-95 HORNE STREET	26 Sep 1997	✓
Certificate	40935-1	HUME CITY COUNCIL	SUNBURY	SUNBURY SHOPPING CENTRE 29-47 HORNE STREET	16 Feb 2000	✓
Statement	35799-1	HUME CITY COUNCIL	TULLAMARINE	CNR MICKLEHAM & FREIGHT RDS	11 Aug 1998	✓
Certificate	22593-1	HUME CITY COUNCIL	TULLAMARINE	2 MELROSE DRIVE	11 Jun 1992	✓
Certificate	28249-1	INDIGO SHIRE COUNCIL	BEECHWORTH	DIFFEY ROAD	23 Feb 1996	✓
Certificate	28248-1	INDIGO SHIRE COUNCIL	BEECHWORTH	HIGH STREET	22 Mar 1996	✓
Statement	26891-1	INDIGO SHIRE COUNCIL	BEECHWORTH	FORMER GASWORKS SITE CORNER ALBERT RD. , HARPER AV.	01 Aug 2006	✓
Statement	31819-1	INDIGO SHIRE COUNCIL	BEECHWORTH	MAYDAY HILLS CHILD CARE CENTRE	11 Aug 1997	✓
Statement	32615-1	INDIGO SHIRE COUNCIL	RUTHERGLEN	RUTHERGLEN BATTERY SITE BATTERY ROAD	22 Jun 1998	✓
Certificate	28256-1	INDIGO SHIRE COUNCIL	YACKANDANDAH	RAILWAY AVENUE	16 Feb 1996	✓
Certificate	41751-1	KINGSTON CITY COUNCIL	ASPENDALE	146-147 NEPEAN HIGHWAY	07 Jun 2000	✓
Statement	51704-1	KINGSTON CITY COUNCIL	BONBEACH	536 NEPEAN HIGHWAY	12 May 2003	✓
Statement	41723-2	KINGSTON CITY COUNCIL	BONBEACH	8 IRISH COURT	05 Jun 2008	✓
Certificate	58038-1	KINGSTON CITY COUNCIL	BONBEACH	FORMER CHISHOLM INSTITUTE OF TAFE SITE 29-63 BREEZE STREET	09 Nov 2007	
Certificate	46897-2	KINGSTON CITY COUNCIL	BONBEACH	PATTERSON RIVER COUNTRY CLUB THE FAIRWAY	19 Mar 2004	✓
Statement	46897-1	KINGSTON CITY COUNCIL	BONBEACH	PATTERSON RIVER COUNTRY CLUB THE FAIRWAY	23 Apr 2002	✓

Printed 2/08/2010 8:10:15 AM Page 42 of 125

Issue	CARMS No	Municipality	Locality	Address	Completed	Avail. to view
Statement	41367-1	MELBOURNE CITY COUNCIL	WEST MELBOURNE	10-22 LAURENS STREET	23 Mar 2000	✓
Statement	21866-1	MELBOURNE CITY COUNCIL	WEST MELBOURNE	16-30 JEFFCOTT STREET	11 Mar 1994	✓
Statement	63014-1	MELBOURNE CITY COUNCIL	WEST MELBOURNE	212 RODEN STREET	02 Apr 2008	✓
Statement	35724-1, 2 & 3	MELBOURNE CITY COUNCIL	WEST MELBOURNE	220 DUDLEY STREET	19 Aug 1998	
Statement	63691-1	MELBOURNE CITY COUNCIL	WEST MELBOURNE	220 RODEN STREET	16 Sep 2008	✓
Statement	27071-1	MELBOURNE CITY COUNCIL	WEST MELBOURNE	33 JEFFCOTT STREET	19 Sep 1995	✓
Statement	46312-1	MELBOURNE CITY COUNCIL	WEST MELBOURNE	3-5 ANDERSON STREET	03 Aug 2001	✓
Statement	44867-2	MELBOURNE CITY COUNCIL	WEST MELBOURNE	37-49 ROSSLYN STREET	05 Dec 2001	✓
Statement	44867-1	MELBOURNE CITY COUNCIL	WEST MELBOURNE	37-49 ROSSLYN STREET	09 Feb 2001	✓
Statement	48180-1	MELBOURNE CITY COUNCIL	WEST MELBOURNE	47-59-63-79 MACKENZIE ROAD	28 Aug 2006	✓
Statement	52659-2	MELBOURNE CITY COUNCIL	WEST MELBOURNE	48 JEFFCOTT STREET	27 Jun 2007	✓
Statement	62990-1	MELBOURNE CITY COUNCIL	WEST MELBOURNE	50-64 JEFFCOTT STREET	29 Oct 2008	✓
Statement	46022-1	MELBOURNE CITY COUNCIL	WEST MELBOURNE	61-63 STANLEY STREET	20 Jul 2001	✓
Statement	63015-1	MELBOURNE CITY COUNCIL	WEST MELBOURNE	86-90 IRELAND STREET	31 Mar 2008	✓
Statement	32617-1	MELBOURNE CITY COUNCIL	WEST MELBOURNE	90-98 RAILWAY PLACE	27 Oct 1997	✓
Statement	31390-1	MELBOURNE CITY COUNCIL	WEST MELBOURNE	FLAGSTAFF CRISES ACCOMMODATION CENTRE RODEN STREET	02 Jun 1997	✓
Statement	42553-1	MELTON SHIRE COUNCIL	DIGGERS REST	37-39 CALDER HIGHWAY	20 Jun 2001	✓
Statement	32622-3	MELTON SHIRE COUNCIL	DIGGERS REST	DEPARTMENT OF DEFENCE FORMER SITE FACILITIES COIMADAI ROAD	13 May 1999	✓

Printed 2/08/2010 8:10:17 AM Page 67 of 125

Issue	CARMS No	Municipality	Locality	Address	Completed	Avail. to view
Certificate	32622-2	MELTON SHIRE COUNCIL	DIGGERS REST	DEPARTMENT OF DEFENCE PROPERTY COIMADAI ROAD	13 May 1999	✓
Certificate	32622-1	MELTON SHIRE COUNCIL	DIGGERS REST	DEPARTMENT OF DEFENCE RURAL PROPERTY COIMADAI ROAD	26 May 1998	✓
Statement	54605-1	MELTON SHIRE COUNCIL	MELTON	393 HIGH STREET	02 Mar 2005	✓
Certificate	55208-1	MELTON SHIRE COUNCIL	MELTON WEST	575 HIGH STREET	20 Apr 2004	✓
Certificate	55208-2	MELTON SHIRE COUNCIL	WEST MELTON	575 HIGH STREET	17 Nov 2006	✓
Statement	46092-A	MILDURA RURAL CITY COUNCIL	MILDURA	CNR FOURTEEN ST & SAN MATEO AVE	01 Mar 2002	
Certificate	46092-B	MILDURA RURAL CITY COUNCIL	MILDURA	CNR FOURTEEN ST & SAN MATEO AVE	01 Mar 2002	
Statement	40575-2	MILDURA RURAL CITY COUNCIL	RED CLIFFS	RED CLIFFS POWER STATION WOOMERA AVENUE	14 Mar 2001	✓
Statement	40575-1	MILDURA RURAL CITY COUNCIL	RED CLIFFS	RED CLIFFS POWER STATION WOOMERA AVENUE	05 Jun 2000	✓
Certificate	39733-1	MITCHELL SHIRE COUNCIL	BROADFORD	CNR JAMIESON ST & STRATH CREEK RD	06 Dec 1999	✓
Statement	27410-1	MITCHELL SHIRE COUNCIL	BROADFORD	1-3 DAVIDSON STREET	25 Jan 1996	✓
Certificate	56505-2	MITCHELL SHIRE COUNCIL	BROADFORD	31-37 MCKENZIE STREET	27 Nov 2007	✓
Certificate	39524-1	MITCHELL SHIRE COUNCIL	KILMORE	CNR FITZROY & GIPPS STS	27 Jan 2000	✓
Certificate	37437-1	MITCHELL SHIRE COUNCIL	KILMORE	MAHER STREET	30 Dec 1999	✓
Certificate	41479-2	MITCHELL SHIRE COUNCIL	KILMORE	100-106 WHITE STREET	03 May 2005	✓
Statement	41479-1	MITCHELL SHIRE COUNCIL	KILMORE	100-106 WHITE STREET	17 Aug 2000	✓
Certificate	45382-1	MITCHELL SHIRE COUNCIL	SEYMOUR	FORMER SEYMOUR SANITARY DEPOT CNR DELATITE & TARCOMBE RDS	15 Aug 2001	✓
Certificate	28251-1	MOIRA SHIRE COUNCIL	NATHALIA	FRASER STREET	14 Feb 1995	✓

Printed 2/08/2010 8:10:17 AM Page 68 of 125

MUNICIPALITY	LOCALITY	ADDRESS	ISSUE
Ballarat City Council	BALLARAT	CANADIAN GULLY RESERVE, GEELONG RD	Historical deposit of mine tailings. Requires assessment and/or clean up.
Ballarat City Council	BROWN HILL	8 DITCHFIELD RD	Solid inert waste has been dumped at the site. Requires assessment and/or clean up.
Ballarat City Council	DELACOMBE	1201-1209 LATROBE ST & 4 HEINZ RD	Current Industrial Site. Requires assessment and/or clean up.
Ballarat City Council	MOUNT CLEAR	WHITEHORSE RD	Former Landfill. Requires on-going management.
Ballarat City Council	WARRENHEIP	LOT 2 SUBDIVISION PLAN PS434445P, BALLARAT- BURRUMBEET RD	Accidental spill/leak (non-industrial site). Requires assessment and/or clean up.
Banyule City Council	ST HELENA	1 EVELYN WAY	Former Landfill. Requires assessment and/or clean up.
Banyule City Council	ST HELENA	1 EVELYN WAY	Industrial waste has been dumped at the site. Requires assessment and/or clean up.
Bayside City Council	BRIGHTON	316-322 NEW ST	Former Service Station. Requires assessment and/or clean up.
Bayside City Council	BRIGHTON	601 HAMPTON ST	Current Service Station. Requires on-going management.
Bayside City Council	CHELTENHAM	18 HAMLET ST	Current Industrial Site. Requires on-going management.
Bayside City Council	HEATHERTON	CNR OLD DANDENONG RD & ELDER ST SOUTH	Illegal dumping. Requires assessment and/or clean up.
Benalla Rural City Council	TARNOOK	LOT 2 LP134138 BASIN RD	Industrial waste has been dumped at the site. Requires assessment and/or clean up.
Brimbank City Council	BROOKLYN	40-60 MCDONALD RD	Former Landfill. Requires on-going management.
Brimbank City Council	BROOKLYN	459 SOMERVILLE RD	Former Industrial Site. Requires assessment and/or clean up.
Brimbank City Council	BROOKLYN	550 GEELONG RD	Former Industrial Site. Requires assessment and/or clean up.
Brimbank City Council	BROOKLYN	594 GEELONG RD (CORNER MCDONALD RD)	Former Landfill. Requires on-going management.
Brimbank City Council	BROOKLYN	69 BUNTING RD	Solid inert waste has been dumped at the site. Requires assessment and/or clean up.
Brimbank City Council	BROOKLYN	69 BUNTING RD	Illegal dumping. Requires assessment and/or clean up.
Brimbank City Council	BROOKLYN	BUNTING RD	Former Landfill. Requires on-going management.
Brimbank City Council	DEER PARK	GATE 6 TILBURN RD	Current Industrial Site. Requires assessment and/or clean up.
Brimbank City Council	KEILOR DOWNS	GREEN GULLY RD	Former Landfill. Requires on-going management.
Brimbank City Council	SUNSHINE	23 CENTRAL AV	Current Industrial Site. Requires assessment and/or clean up.





MUNICIPALITY	LOCALITY	ADDRESS	ISSUE
Brimbank City Council	SUNSHINE	47 MCINTYRE RD	Former Industrial Site. Requires on-going
			management.
Brimbank City Council	SUNSHINE NORTH	DUKE ST	Waste Acid Sulfate Soils. Requires on-going
			management.
Brimbank City Council	SYDENHAM	FORMER SYDENHAM	Former Landfill. Requires assessment and/or
		QUARRY, SYDENHAM RD	clean up.
Campaspe Shire Council	BAMAWM	LOT 2 PLAN OF	Industrial waste has been dumped at the site.
		SUBDIVISION 544316M	Requires assessment and/or clean up.
		PARISH OF TORRUMBURRY	
		MITIAMO-ECHUCA RD	
Campaspe Shire Council	ECHUCA	ECHUCA LANDFILL	Former Landfill. Requires on-going management.
		ECHUCA-KYABRAM RD	The state of the s
Campaspe Shire Council	KYABRAM	GRAHAM RD	Former Landfill. Requires on-going management.
Campaspe Sime Council	KI7 IDI V IIVI	STO WITH THE	Tomer Editable Requires on going management.
Cardinia Shire Council	NAR NAR GOON	FIVE MILE RD	Former Landfill. Requires on-going management.
Cardina Crine Council	NAK WAK GOOK	TIVE WILL IND	Tomer Editam. Requires on-going management.
Casey City Council	CRANBOURNE	LOT 7, 9, 10, 11 & 12	Former Landfill. Requires on-going management.
Casey City Couriei	CIVAINDOURINE	STEVENSONS RD	Tomler Landini. Requires on-going management.
Casay City Caupail	NARRE WARREN	QUARRY RD	Former Landfill. Requires on-going management.
Casey City Council	NORTH	QUARRY RD	Former Landini. Requires on-going management.
Central Goldfields Shire Council		DOTTO LA	Farment andfill Describes an arrive meanagement
Central Goldfields Shire Council	CARISBROOK	POTTS LA	Former Landfill. Requires on-going management.
	00140	DDUGE OF	E 1 1511 D :
Colac-Otway Shire Council	COLAC	BRUCE ST	Former Landfill. Requires on-going management.
Colac-Otway Shire Council	MARENGO	ROBERTS RD	Former Landfill. Requires on-going management.
Colac-Otway Shire Council	WINCHELSEA	208 DICKSONS RD	Livestock dip. Requires assessment and/or
			clean up.
Corangamite Shire Council	GLENORMISTON	TERANG-MORTLAKE RD	Former Landfill. Requires on-going management.
Corangamite Shire Council	NOORAT	137 GLENORMISTON RD	Industrial waste has been dumped at the site.
			Requires assessment and/or clean up.
Corangamite Shire Council	TIMBOON	77 BARRETT ST	Former Service Station. Requires assessment
			and/or clean up.
Darebin City Council	NORTHCOTE	CNR CLIFTON ST & WALES	Former Landfill. Requires on-going management.
		ST	
Darebin City Council	PRESTON	140 HIGH ST	Former Industrial Site. Requires assessment
			and/or clean up.
Darebin City Council	PRESTON	3 NEWMAN ST	Former Industrial Site. Requires assessment
			and/or clean up.
Darebin City Council	PRESTON	62 ALBERT ST	Current Industrial Site. Requires on-going
			management.
Darebin City Council	PRESTON	67-79 HIGH ST	Current Service Station. Requires assessment
			and/or clean up.
Darebin City Council	RESERVOIR	LOT 87 NEWLANDS RD	Former Landfill. Requires on-going management.
East Gippsland Shire Council	BAIRNSDALE	201 MAIN ST	Former Service Station. Requires assessment
			and/or clean up.
	D 41D110D 41 E	004 005 MAINLOT	E
East Gippsland Shire Council	BAIRNSDALE	201-205 MAIN ST	Former Service Station. Requires assessment





MUNICIPALITY	LOCALITY	ADDRESS	ISSUE
Hindmarsh Shire Council	DIMBOOLA	C/A 15 32 & 32A PARISH OF	Industrial waste has been dumped at the site.
	BIIVIBOOLI	WATCHEGATCHECA SALLMANS RD	Requires assessment and/or clean up.
Hobsons Bay City Council	ALTONA	401 KOROROIT CREEK RD	Current chemical storage facilty. Requires assessment and/or clean up.
Hobsons Bay City Council	ALTONA	541-583 KOROROIT CREEK RD	Current chemical storage facilty. Requires assessment and/or clean up.
Hobsons Bay City Council	ALTONA	ELFIELD MEADOWS ESTATE DEFINED BY VOLUME 10426 FOLIO 035 & VOLUME 10369 FOLIO 278	Waste Acid Sulfate Soils. Requires on-going management.
Hobsons Bay City Council	ALTONA	FORMER ALTONA LANDFILL, QUEEN ST	Former Landfill. Requires on-going management.
Hobsons Bay City Council	ALTONA	MCARTHURS RD	Former Landfill. Requires on-going management.
Hobsons Bay City Council	ALTONA	CNR MILLERS RD & KOROIT CREEK RD	Current Industrial Site. Requires assessment and/or clean up.
Hobsons Bay City Council	ALTONA NORTH	KYLE RD	Former Landfill. Requires on-going management.
Hobsons Bay City Council	NEWPORT	411 DOUGLAS PDE	Current Industrial Site. Requires assessment and/or clean up.
Hobsons Bay City Council	NEWPORT	SHELL, BURLEIGH ST	Current petroleum storage site. Requires assessment and/or clean up.
Hobsons Bay City Council	NEWPORT	UNDERGROUND SECTION OF PETROLEUM PIPELINES THAT RUN UNDER CHAMPION RD	Current Industrial Site. Requires assessment and/or clean up.
Hobsons Bay City Council	SOUTH KINGSVILLE	22 NEW ST	Former Landfill. Requires assessment and/or clean up.
Hobsons Bay City Council	SPOTSWOOD	18-24 DRAKE ST	Current petroleum storage site. Requires assessment and/or clean up.
Hobsons Bay City Council	SPOTSWOOD	SPOTSWOOD DEPOT 512-578 MELBOURNE RD	Railway yard. Requires assessment and/or clean up.
Hobsons Bay City Council	YARRAVILLE	YARRAVILLE TERMINAL, FRANCIS ST	Current petroleum storage site. Requires assessment and/or clean up.
Horsham Rural City Council	HAVEN	4476 HENTY HWY	Industrial waste has been dumped at the site. Requires assessment and/or clean up.
Hume City Council	BULLA	570 WILDWOOD RD	Solid inert waste has been dumped at the site. Requires on-going management.
Hume City Council	CAMPBELLFIELD	1735 SYDNEY RD	Current Industrial Site. Requires assessment and/or clean up.
Hume City Council	CAMPBELLFIELD	MAHONEYS RD	Former Landfill. Requires on-going management.
Hume City Council	CRAIGIEBURN	9/11 TECHNICAL DR	Current Industrial Site. Requires assessment and/or clean up.
Hume City Council	CRAIGIEBURN	FORMER CRAIGIEBURN RD LANDFILL	Former Landfill. Requires on-going management.
Hume City Council	GREENVALE	WOODLANDS HISTORIC PARK	Illegal dumping. Requires on-going management.





MUNICIPALITY	LOCALITY	ADDRESS	ISSUE
Hume City Council	SOMERTON	CLIFFORDS RD	Current Industrial Site. Requires on-going
,			management.
Hume City Council	TULLAMARINE	WESTERN AV	Former Landfill. Requires on-going management.
Kingston City Council	CHELSEA	476-482 NEPEAN HWY	Former Service Station. Requires assessment and/or clean up.
Kingston City Council	CHELSEA	FORMER CHELSEA LANDFILL MULKARRA DR	Former Landfill. Requires on-going management.
Kingston City Council	CHELSEA	SCOTCH PDE	Former Landfill. Requires on-going management.
Kingston City Council	CLAYTON SOUTH	CNR CLAYTON RD & RYANS RD	Former Landfill. Requires on-going management.
Kingston City Council	CLAYTON SOUTH	LOT 8 ELDER ST	Former Landfill. Requires on-going management.
Kingston City Council	CLAYTON SOUTH	RYANS RD	Former Landfill. Requires on-going management.
Kingston City Council	MOORABBIN	105-115 COCHRANES RD	Current Industrial Site. Requires assessment and/or clean up.
Kingston City Council	MORDIALLOC	78-86 WHITE ST	Former Industrial Site. Requires assessment and/or clean up.
Knox City Council	BAYSWATER	489 MOUNTAIN HWY	Current Industrial Site. Requires assessment and/or clean up.
Knox City Council	WANTIRNA	699 BORONIA RD	Current Service Station. Requires assessment and/or clean up.
Knox City Council	WANTIRNA SOUTH	LLEWELLYN PARK CATHIES LA WEST OF HELPMANN ST	Former Landfill. Requires on-going management.
Latrobe City Council	MORWELL	TRARALGON WEST RD	Current Industrial Site. Requires on-going management.
Latrobe City Council	TRARALGON	14-16 QUEENS PDE	Current Industrial Site. Requires assessment and/or clean up.
Latrobe City Council	TRARALGON	LOY YANG B 3/4 BENCH BARTONS LA	Ash pond with a Groundwater Attenuation Zone. Requires on-going management.
Latrobe City Council	TRARALGON	LOY YANG SWITCHYARD BARTONS LA	Ash pond with a Groundwater Attenuation Zone. Requires on-going management.
Macedon Ranges Shire Council	BULLENGAROOK	HOBBS RD	Former Landfill. Requires on-going management.
Macedon Ranges Shire Council	KYNETON	REDESDALE RD	Former Landfill. Requires on-going management.
Macedon Ranges Shire Council	PIPERS CREEK	232 NORTHUMBERLAND RD	Illegal dumping. Requires assessment and/or clean up.
Macedon Ranges Shire Council	WOODEND NORTH	ALLOTMENT N1 SEC 66 PARISH OF WOODEND 10 LODGE WOOD RD	Industrial waste has been dumped at the site. Requires assessment and/or clean up.
Maribyrnong City Council	BROOKLYN	FORMER JAMES HARDIE LANDFILL, HARDIE RD	Former Landfill. Requires on-going management.
Maribyrnong City Council	YARRAVILLE	1-3 HIGH ST	Former Industrial Site. Requires on-going management.
Maribyrnong City Council	YARRAVILLE	221A & 221B WHITEHALL ST	Former Industrial Site. Requires on-going management.
Maribyrnong City Council	YARRAVILLE	281-295 WHITEHALL ST	Former Industrial Site. Requires assessment and/or clean up.






MUNICIPALITY	LOCALITY	ADDRESS	ISSUE
Maribyrnong City Council	YARRAVILLE	281-295 WHITEHALL ST	Former Industrial Site. Requires on-going management.
Maribyrnong City Council	YARRAVILLE	295 WHITEHALL ST	Current Industrial Site. Requires assessment and/or clean up.
Maribyrnong City Council	ASCOT VALE	421 - 431 MT ALEXANDER RD	Former Service Station. Requires assessment and/or clean up.
Maribyrnong City Council	FOOTSCRAY	FARNSWORTH AV	Former Landfill. Requires on-going management.
Maribyrnong City Council	MAIDSTONE	9-15 WILLIAMSON RD	Former Industrial Site. Requires assessment and/or clean up.
Maribyrnong City Council	WEST FOOTSCRAY	SOMERVILLE RD	Former Industrial Site. Requires on-going management.
Maroondah City Council	CROYDON	DORSET PUBLIC GOLF COURSE, TRAWALLA RD	Former Landfill. Requires on-going management.
Maroondah City Council	CROYDON	CNR MT DANDENONG RD & ANZAC ST	Current Service Station. Requires on-going management.
Maroondah City Council	RINGWOOD	385-389 CANTERBURY RD	Current Service Station. Requires on-going management.
Maroondah City Council	RINGWOOD EAST	18 MOUNT DANDENONG RD	Current Service Station. Requires assessment and/or clean up.
Melton Shire Council	MELTON	FORMER MELTON SHIRE LANDFILL, FERRIS RD	Former Landfill. Requires on-going management.
Melton Shire Council	MOUNT COTTRELL	MT COTTRELL RESERVE 180 FAULKNERS RD	Solid inert waste has been dumped at the site. Requires assessment and/or clean up.
Melton Shire Council	RAVENHALL	53-61 REBECCA DR	Industrial waste has been dumped at the site. Requires assessment and/or clean up.
Melton Shire Council	RAVENHALL	53-61 REBECCA DR	Industrial waste has been dumped at the site. Requires on-going management.
Mildura Rural City Council	MILDURA	CALTEX DEPOT 42 NINTH ST	Current Service Station. Requires assessment and/or clean up.
Mildura Rural City Council	MILDURA	KOORLONG RD	Former Landfill. Requires on-going management.
Mitchell Shire Council	BROADFORD	HIGH ST	Former Landfill. Requires on-going management.
Mitchell Shire Council	NORTHWOOD	1630 NORTHWOOD RD	Solid inert waste has been dumped at the site. Requires assessment and/or clean up.
Mitchell Shire Council	SEYMOUR	117 WIMBLE ST	Current Industrial Site. Requires assessment and/or clean up.
Mitchell Shire Council	SEYMOUR	69 ANZAC AV	Former Industrial Site. Requires assessment and/or clean up.
Moira Shire Council	COBRAM	(LOT 2 PLAN 325598) 129 COBRAM-KOONOOMOO RD	Former Landfill. Requires on-going management.
Moira Shire Council	NUMURKAH	ALLOTMENT 1 SECTION 46 (RAILWAY PLACE)	Industrial waste has been dumped at the site. Requires assessment and/or clean up.
Moira Shire Council	NUMURKAH	PARISH OF KATUNGA C/A 14 SECT D NARING RD	Former Landfill. Requires on-going management.









Keilor Historical Society Inc.
ABN 78 696 736 709 Incorporation No. A0021913R

PO Box 263, Keilor. Vic. 3036

18-24 ROBERTSONS ROAD, TAYLORS LAKES

Robertsons Road, which appears on old maps, originally ran from the Calder Highway to the Keilor-Melton Road but since the 1990s it no longer allows vehicular access to the Keilor-Melton Road.

The suburb of Taylors Lakes and the Taylors Creek, which flows through it, take their name from William Taylor, a Scottish immigrant, who settled in Keilor in the late 1840s after buying 13,000acres of land for sheep farming. He built "Ovenewton" (Melway 14 E2) a small homestead in 1849 and later added a tower; as a result of the extension it was referred to as "Overnewton Castle"

"Overnewton" was largely self sufficient; its water supply came from the Taylors Creek which flowed through William Taylors land. He created several of small lakes along the creek to store water which was piped from the last lake in the series to a cistern on his property. Several of these lakes form a feature of the Watergardens Shopping Centre (Melway 3 E12) while further downstream other lakes are adjacent to the Taylors Lake Shopping Centre (Melway 13 K2).

After William Taylor's death in 1903, his land, with the exception of 200 acres surrounding "Overnewton", was sold to the Closer Settlement Board of Victoria in 1907 for subdivision. The Victorian Government at that time aimed to settle more people on the land. It bought large pastoral properties and subdivided them into smaller allotments which were made available at low rates of interest to families with limited assets.

Nos 18-24 Robertsons Road was part of the farm owned by the Welsh family in the 20th century. We do not know the dates of their occupancy. Neville Welsh trained horses for harness racing with considerable success. His training track was located on the site under review and can be seen on the Google satellite

image. The line of trees on the image indicates the approximate location of the Welsh residence.

The area remained rural until circa 1970. At that time the Keilor-Melton Road was a country road with wide gravelled verges and a metalled strip in the centre. Residential development began on the south side of the Keilor-Melton Road in the 1970s with retail areas following in the 1990s.

The land surrounding 18-24 Robertsons Road was developed as a residential area from about 1995. For a short time in the early 1990s Nos 18-24 Robertson Road, together with an adjacent site, was reserved by the Department of Education as a school site. Apart from that the site has remained as open land to the present.

SUMMARY To the best of our knowledge this site has been used for agricultural purposes from the late 1840s to circa 1970



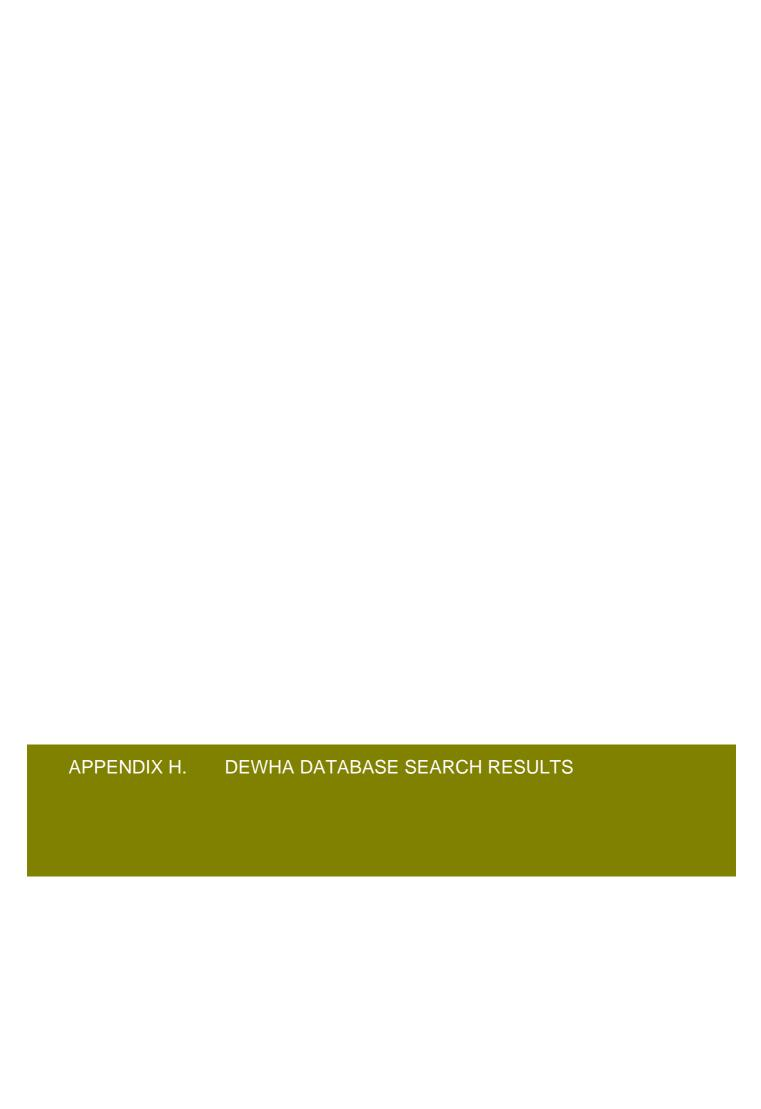












AHPI - Results 4/09/10 10:43 PM

AUSTRALIAN HERITAGE PLACES INVENTORY

[New Search]

No records matched your query.

Report produced: 4/9/2010

AHPI URL: http://www.environment.gov.au/heritage/ahpi/index.html

AHPI – Results 4/09/10 10:44 PM

AUSTRALIAN HERITAGE PLACES INVENTORY

[New Search]

1. <u>Albion Explosives Factory (former) Historic</u>

Elements

Ballarat Rd, Deer Park, VIC

2. **BRIDGE**

OVER MARIBYRNONG RIVER, NEAR CALDER HIGHWAY

KEILOR, VIC

3. Gatehouse of Overnewton (former)

Old Calder Hwy, Keilor, VIC

4. Harricks Cottage

Harricks Rd, Keilor Park, VIC

5. <u>Indigenous Place</u>

Keilor, VIC

6. <u>Indigenous Place</u>

Kealba, VIC

7. **JOHN DARLING AND SON FLOUR MILL**

74 SYDNEY STREET ALBION, VIC

8. MASSEY FERGUSON COMPLEX

DEVONSHIRE ROAD SUNSHINE, VIC

9. McKay Memorial Gardens Precinct

Anderson Rd, Sunshine, VIC

10. Organ Pipes National Park

Organ Pipes Rd, Keilor North, VIC

11. **OVERNEWTON**

CALDER HIGHWAY AND OVERNEWTON ROAD KEILOR, VIC

12. Overnewton Homestead, Stone Outbuildings and

Gatehouse

Overnewton Rd, Keilor, VIC

13. RAIL BRIDGE (ALBION VIADUCT)

OVER MARIBYRNONG RIVER BETWEEN JACANA AND

ALBION STATIONS KEILOR EAST, VIC

14. <u>St Augustines Catholic Church</u>

636 Fullarton Rd, Keilor Park, VIC

LGA: Brimbank City

Source: Register of the National

Estate

LGA: Brimbank City

Source: Victorian Heritage Register

LGA: Brimbank City

Source: Register of the National

Estate

LGA: Brimbank City

Source: Register of the National

Estate

LGA: Brimbank City

Source: Register of the National

Estate

LGA: Brimbank City

Source: Register of the National

Estate

LGA: Brimbank City

Source: Victorian Heritage Register

LGA: Brimbank City

Source: Victorian Heritage Register

LGA: Brimbank City

Source: Register of the National

Estate

LGA: Brimbank City

Source: Register of the National

Estate

LGA: Brimbank City

Source: Victorian Heritage Register

LGA: Brimbank City

Source: Register of the National

Estate

LGA: Brimbank City

Source: Victorian Heritage Register

LGA: Brimbank City

Source: Register of the National

AHPI - Results 4/09/10 10:44 PM

Estate

15. <u>Trestle Bridge</u>

Arundel Rd, Keilor, VIC

LGA: Brimbank City

Source: Register of the National

Estate

16. Wrought Iron Road Bridge over Maribyrnong River

Old Calder Hwy, Keilor, VIC

LGA: Brimbank City


Source: Register of the National

Estate

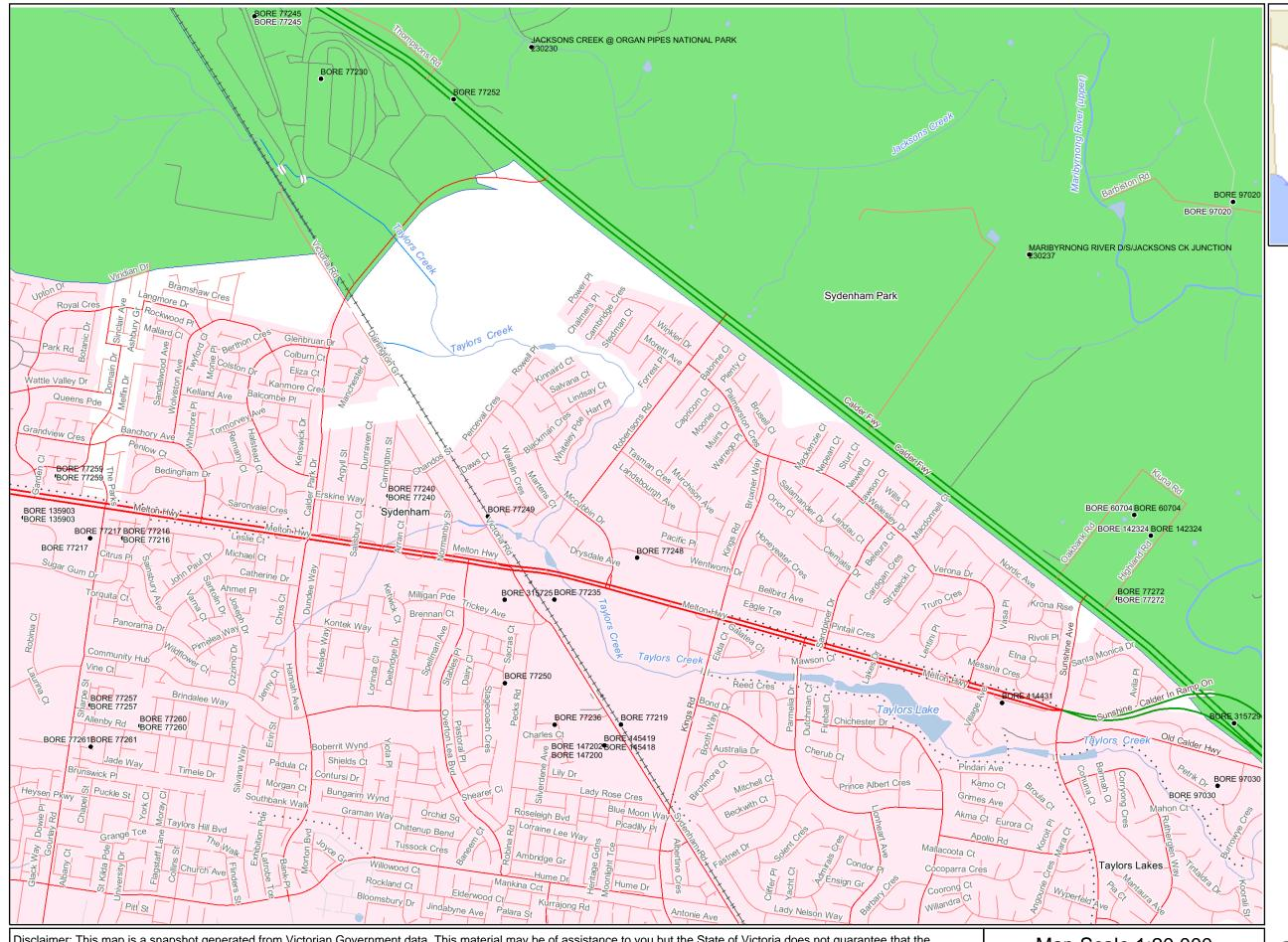
Query matched 16 records.

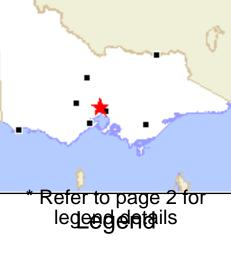
Report produced: 4/9/2010

AHPI URL: http://www.environment.gov.au/heritage/ahpi/index.html











Disclaimer: This map is a snapshot generated from Victorian Government data. This material may be of assistance to you but the State of Victoria does not guarantee that the publication is without flaw of any kind or is wholly appropriate for your particular purposes and therefore disclaims all liability for error, loss or damage which may arise from reliance upon it. All persons accessing this information should make appropriate enquiries to assess the currency of the data.

Generated at http://nremap-sc.nre.vic.gov.au/MapShare.v2/

Produced on Tue Aug 17 10:05:08 EST 2010

Map Scale 1:20,000
NOT FOR NAVIGATION






Department of Sustainability and Environment

Map created Tue Aug 17 09:39:52 EST 2010





Disclaimer: This map is a snapshot generated from Victorian Government data. This material may be of assistance to you but the State of Victoria does not guarantee that the publication is without flaw of any kind or is wholly appropriate for your particular purposes and therefore disclaims all liability for error, loss or damage which may arise from reliance upon it. All persons accessing this information should make appropriate enquiries to assess the currency of the data.



Produced on Tue Aug 17 10:05:08 EST 2010





WORKSAFE VICTORA AND ENERGY SAFE APPENDIX J. VICTORIA SEARCH RESULTS



222 Exhibition Street Melbourne Vic 3000 GPO BOX 4306 Melbourne VIC 3001 Tel /03 9641 1555 Fax / 03 9641 1222 worksafe.vic.gov.au

Our ref: F2010/00804 Your ref: Kathryn Proctor

16 September 2010

1 7 SEP 2010

Meinhardt Infrastructure & Environment Level 12 501 Swanston Street MELBOURNE VIC 3000

Dear Sir or Madam:

RE: FREEDOM OF INFORMATION (Fol) REQUEST Dangerous Good Search – 18 – 24 Robertsons Road Sydenham

I refer to your request received by WorkSafe on 6 September 2010 and validated by the payment of the \$23.90 application fee.

I understand your request as being for the release of dangerous goods information on the site mentioned above.

Enquires with the relevant staff of the Authority reveal that no dangerous goods information was found, and therefore no documents exist.

Accordingly, I am informing you of your right, pursuant to Section 27(1) (e) of the Fol Act 1982, to make a complaint to the Ombudsman, in that, all documents cannot be located, with this agency. Ombudsman Victoria contact details 9613 6222 or 1800 806314.

If you have any gueries, please contact Janelle Mahoney on 9641 1874.

Yours sincerely,

Janelle Mahoney (WorkSafe Fol Officer)





21 September, 2010

Meinhardt Infrastructure & Environment Pty Ltd Level 12 501 Swanston Street MELBOURNE VIC 3000

Our reference: F58427

Attention:

Kathryn Proctor

Dear Ms Proctor

Freedom of Information Request—Cathodic Protection Systems (18-24 Robertsons Road, Sydenham)

I acknowledge receipt of your letter dated 6 September, 2010, in which you have made a request for information under the Freedom of Information Act 1982 ("the FOI Act"). Receipt of a cheque for \$23.90 in payment of the application fee is also acknowledged.

In accordance with the FOI Act, please find attached the result of a search carried out by our electrolysis section.

Please note that Energy Safe Victoria will conduct such searches without the need to make a formal freedom of information application. In future you may request these searches by emailing Glenn Carrig, Manager of Electrolysis Mitigation, at: gcarrig@esv.vic.gov.au.

Please do not hesitate to contact me if you have any gueries.

Yours sincerely

Anthony Bottegal

Legal Officer

M abottegal@esv.vic.gov.au 99

9203 9749





16 September, 2010

TO:

Kathryn Proctor

Meinhardt Infrastructure & Environment Pty Ltd

Fax:

8676 1201

Ph:

8676 1200

SEARCH FOR CATHODIC PROTECTION SYSTEMS

With reference to your letter of 06/09/2010, a search of the CP database has failed to identify any cathodic protection systems that have been registered at the following location:

18-24 Robertsons Road, Sydenham.

Yours sincerely

Glenn Carrig

MANAGER ELECTROLYSIS MITIGATION

